

AGENDA

The City of Rolla Planning & Zoning Commission Rolla City Council Chambers, 901 North Elm Street Tuesday, June 14, 2022 at 5:30 PM

Commission Members:

Chairperson Don Brown, Vice-Chairperson Russell Schmidt, Secretary-Treasurer Robert Anderson, Lister Florence, Jr., Kevin Crider, Janece Martin, Monte Shields, Monty Jordan, Vacant

I.	APPROVE MINUTES:	Review of the Minutes from the Planning and Zoning							
		Commission	meeting	held	on	Tuesday,	May	10,	2022.

II. REPORT ON RECENT CITY COUNCIL ACTIONS: NONE

III. OLD BUSINESS:

IV. NEW BUSINESS:

- 1. <u>SUB22-05, Wolfe's Corner:</u> Minor Subdivision to combine two residential lots into one lot in the R-1, Single-family Residential district at 1220 Devonshire Ln.
- 2. <u>SUB22-06, University Fraternity Subdivision No. 3:</u> Minor Subdivision to combine six university-owned lots into one lot and vacate certain easements; located in the GI, Government and Institutional district on Fraternity Drive.

V. PUBLIC HEARING:

- 1. <u>ZON22-02, Car Mart:</u> Rezoning (map amendment) from the C-1, Neighborhood Commercial district to the C-2, General Retail district at 1306 Hwy 72 East.
- <u>VAC22-01, Curators of the University of Missouri:</u> Vacation of the remainder of Spring Street, north of 13th Street; a portion of 13th Street, between Spring Street and Bishop Avenue; and the remainder of an alley between Spring Street and Bishop Ave and 13th Street and University Dr.
- 3. <u>VAC22-02, Curators of the University of Missouri:</u> Vacation of State Street north of 11th Street.
- 4. <u>TXT22-01, Homeless Shelters and related uses:</u> Text Amendments to Sections 42.141, Definition; 42.177, R-3 Multi-family district; 42.189, General Retail districts; 42.192, Highway Commercial districts; 42.194, Center-City districts; 42.196, Light Manufacturing districts; 42.223, Reserved; 42.224, Residential Group Homes; 42.225 and 42.226, Reserved.

VI. OTHER BUSINESS/REPORTS FROM THE CHAIRPERSON, COMMITTEE, OR STAFF:

NONE

NONE

VII. CITIZEN COMMENTS:

NEXT MEETING DATE:

MINUTES ROLLA PLANNING AND ZONING COMMISSION MEETING ROLLA CITY HALL COUNCIL CHAMBERS TUESDAY, MAY 10, 2022

Presiding:	Don Brown, Chairperson
<u>Commission Members Present:</u>	Robert Anderson, Lister Florence Jr., Janece Martin, Russell Schmidt, Monte Shields, Kevin Crider, Monty Jordan
Commission Members Absent:	None
I. APPROVE MINUTES:	Review of the Minutes from the Planning and Zoning Commission meeting held on Tuesday, April 12, 2022. Chairperson Don Brown approved the minutes as

printed and distributed.

II. REPORT ON RECENT CITY COUNCIL ACTIONS:

- <u>SUB22-03, Bradley Addition:</u> A Minor Subdivision Final Plat to combine several lots into 3 lots; dedicate rights-of-way for 13th Street and Tim Bradley Way; and vacate portions of the rights-of-way of Spring Avenue, 13th Street, and an alley between Poole Ave, Spring Ave, 13th Street, and University Dr. *Approved by City Council at May 2, 2022 meeting.*
- <u>SUB22-04, Replat of Lots 2 and 3 Happy Jack's:</u> A Minor Subdivision Final Plat to reorganize 2 residential lots. *Approved by City Council at April 18, 2022 meeting.*
- <u>SUB22-02, Jordan Subdivision #2</u>: A Minor Subdivision Final Plat to reorganize 3 commercial lots into 2 lots. *Approved by City Council at April 18,* 2022 meeting.
- <u>CUP21-02, Cellective Solutions, LLC:</u> Conditional Use Permit (CUP) to allow a Wireless Communications Facility not permitted by Section 42-400 or 42-401. *Approved with conditions by City Council at April 18, 2022 meeting.*

III. OLD BUSINESS:

1. <u>SUB21-07, Ridgeview Christian Church Plat 1:</u> A Minor Subdivision Final Plat to combine several lots into one lot and vacate the rights-of-way of Walker Ave and Ridgeview Rd adjacent to the property. Applicant has withdrawn their request.

<u>A motion was made by Russell Schmidt, seconded by Janece Martin, to accept the withdrawal</u> request. A voice vote on the motion showed all in favor.

IV. PUBLIC HEARING:

1. <u>ZON22-01, Cellective Solutions:</u> A rezoning (map amendment) from the C-3, Highway Commercial district to the M-1, Light Manufacturing district at 1898 Old Saint James Rd.

Tom Coots presents the staff report. This request was presented at the last meeting, however, a procedural error was discovered. The request was re-advertised and the public hearing was held again out of an abundance of caution.

Don Brown opens the public hearing.

Zach Buchheit is a representative for SBA Communications located at 7700 Forsyth Boulevard Suite 1100, St. Louis, MO 63105. He believes this application doesn't comply with the purpose of the Code. He states the purpose of this rezoning is only to allow a different sized cell tower.

Buchheit asks if the Commission knew of any other properties with a split zoning on a lease area. **Brown** states there are other properties that have split zoning but are on separate lots. **Buchheit** states he was unsure if the Code allowed for split zoning on a lease area, and asks the Commission if they knew. **Brown** states he is unsure if it is an issue.

Buchheit also asks if a land owner can waive the buffer requirement, since he believed this was the City's right. He also mentions that this request could be considered spot zoning. In this case, there would be additional considerations under state law. He also expresses concern regarding the boundary lines for tax and assessment purposes.

Buchheit believes this application is a creative way to circumvent the CUP requirements for Cell towers.

Seeing no questions from the audience or commissioners, Brown closes the public hearing.

<u>A motion was made by Russell Schmidt, seconded by Monte Shields, to recommend approval</u> to City Council to rezone the subject property from C-3, Highway Commercial District to the <u>M-1, Light Manufacturing District. A roll call vote on the motion showed the following: Ayes:</u> <u>Anderson, Florence, Martin, Schmidt, Shields, Crider, and Jordan. Nays: None. The motion</u> <u>passes unanimously.</u>

V. NEW BUSINESS:

1. <u>Site Plan Review:</u> 602 N Cedar; 407 E 6th; and 603 N Walnut for development in the Rolla Arts and Entertainment Overlay District.

Coots presents the staff report.

Lister Florence asks if the applicant is tied to the site plan submitted. **Coots** states that the applicant would be tied to the submitted site plan, but staff could approve small changes.

<u>A motion was made by Monte Shields, seconded by Monty Jordan, to approve the subject site</u> plan. A voice vote on the motion showed all in favor.

VI. OTHER BUSINESS / REPORTS FROM COMMITTEE OR STAFF: NONE

VII. CITIZEN COMMENTS:

NONE

Meeting adjourned: 5:56 p.m. Minutes prepared by: Sarah West

NEXT MEETING:

Tuesday, June 14, 2022



Meeting Date: June 14, 2022

Subject: Wolfe's Corner: a Minor Subdivision Final Plat to reorganize two residential lots into one lot.

Background: The applicant owns two residential lots in the Woodcrest Estates Resubdivision and seeks to construct a pool on the property. However, the existing house is entirely on one lot and the desired pool location is on the other lot. The zoning codes do not allow an accessory structure to be constructed by itself on a lot without a primary structure (house). The lots need to be combined to allow for the proposed pool.

Application and Notice:

Applicant/Owner -	Carrie Wolfe
Public Notice -	https://www.rollacity.org/agenda.shtml
City Council Date -	June 20, 2022

Property Details:

Current zoning -	R-1, Single-family
Current use -	Residential
Land area -	Lot 1: 0.64 acres

Public Facilities/Improvements:

Streets -	The subject property has frontage on Devonshire Ln and Stratford Ln, both local streets.
Sidewalks -	No sidewalks are located adjacent to the property.
Utilities -	The subject property should have access to all needed utilities.
Comprehensive Plan:	The Comprehensive Plan designates the subject property as being appropriate for Low Density residential uses.
Discussion:	The proposed plat appears to meet all zoning and subdivision requirements.
Eindinge:	

Findings:

- 1. The proposed minor subdivision would combine two residential lots.
- 2. The plat appears to be in compliance with all applicable zoning, subdivision, and other requirements.

Alternatives:

- 1. Find the request meets all applicable requirements and recommend the City Council approve the request.
- 2. Find that the request could meet all applicable requirements with the imposition of reasonable conditions and recommend that the City Council conditionally approve the request.
- 3. Find that the request does not meet all applicable requirements and recommend that the City Council deny the request.
- 4. Find that additional information and discussion is needed prior to making a recommendation and table the request to a certain date.

Prepared by:	Tom Coots, City Planner
Attachments:	Area Map, Application, Plat







Project Information:

Case No: SUB22-05 Location: 1220 Devonshire Lane Applicant: Carrie Wolfe Request:

Minor Subdivision to combine two residential lots into one lot



For More Information Contact:

Tom Coots, City Planner tcoots@rollacity.org

> (573) 426-6974 901 North Elm Street City Hall: 2nd Floor 8:00 – 5:00 P.M. Monday - Friday

9	d ck#217352
ROLLA	COMMUNITY DEVELOPMENT DEPARTMENT 901 North Elm St Rolla, MO 65401 P.O. Box 979
n a standarden egen men var i været stande for er særeter forskereter i kommen er se se se terfer i se	rollacity.org/comdev
SUBDIVISION	
Contact Information:	Property/Request Information:
Property Owner: <u>Carrie Wolfe</u> Name(s) <u>IZZO DeVonShire Ln</u> Mailing Address <u>Rolla, MO 65401</u> City, State, Zip <u>(S73) 202-5076</u> Phone	Request: Sketch Plat Major Subdivision Replat Subdivision Variance Vacation of ROW/easement
Email Agent/Applicant (If Different Than Property Owner):	1220 Devonshire Ln Property Address/Location R-I Residential
Name	Property Zoning
Mailing Address	2 existing proposed
City, State, Zip	Number of existing and new lots proposed
Phone	WOLF'S CORNER
Email	Name of Subdivision

APPLICATION CHECKLIST:

Applicant Checks Boxes	\$350 (Improvement Pla Plat (5 paper copi		(44) or \$69)	VI V V V VI V V V City Staff Verifies
Case No: 50) B	OFFICE USE ONLY: DRC Meeting Date: 5.17.92 Advertise By:	PC Hearing Date: CC Hearing Date:	6.20.22/2 2 2

UPDATED 8/1/2019

INFORMATION:

(Optional) Sketch Plats must include the following information (Section 42-32.1):

- 1. Proposed subdivision name, contact information for property owner, north arrow, scale, date.
- 2. Location map, general dimensions of property lines, existing easements, ROW's, buildings, cemeteries, watercourses, flood areas, contours, ect.
- 3. Name, location, dimensions of existing streets; name, width, classification or proposed streets and alleys.
- 4. Existing utilities and stormwater management facilities on and adjacent to property.
- 5. Location, dimensions, and configuration of proposed lots.
- 6. Location and general layout of proposed water and sewer lines.

Preliminary Plats must include the following information (Section 42-32.2):

1. Legal description and boundary line.

- 2. Name and location of adjoining existing subdivisions, streets, ROW widths, alleys, property lines, ect.
- 3. Proposed streets with width, centerline, grade, length; dimensions of easements and alleys, ect.
- 4. Existing property lines, buildings, and utilities.
- 5. Arrangement, location, dimensions of proposed lots with area, line bearings, angles, and setbacks.
- 6. Location, dimensions, and area of land to be dedicated or reserved for common ownership.
- 7. Contour lines, water courses, ravines, culverts, bridges, ponds, ect.
- 8. Proposed sewer lines, storm sewer lines, drainage facilities, bridges, ect. and easements

Final Plats must include the following information (Section 42-32.3):

- 1. Items shown on Preliminary Plat except contours, land features, street grades, and utilities.
- 2. Plat restrictions and restrictive covenants regarding building permits.
- 3. Dedication deeding for easements, streets, alleys, parkland, ect.
- 4. Access limitation and improvement acceptance notes.
- 5. Planning and Zoning Commission and City Council approval.
- 6. City and County tax release.

7. Surveyors and Recorders Certificate.

Note: A Major Subdivision must include a Preliminary Plat. A Major Subdivision is a subdivision which creates (5) or more lots and/or requires the extension of streets.

Vacations of rights-of-way or easements must include a Vacation Exhibit which shows property lines, buildings, utilities or public infrastructure within 30 feet of the area to be vacated. Property lines and building locations must be based on a survey. Utility locations may be from field observations, GIS, utility companies, and/or field markings.

Acknowledgement and Authorization:

The owner(s) understand and agree that the application will be placed on hold until a complete application and all required items on the checklist are received. The owner(s) understand and agree to permitting employees of the City of Rolla to enter the subject property for purposes of posting a yard sign(s), retrieving the yard sign(s), taking photographs of the property/building(s), and investigating the property for pertinent information related to the request. Should ownership of the property change after the application is submitted, authorization is required from the new owner to continue with the review of the request, or the request will be withdrawn from consideration. The undersigned understands that refunds may be provided if the request is withdrawn prior to the Planning Commission hearing, less any costs already incurred.

Property Owner(s):

arrie Wolfe

Applicant/Agent (If Different From Owner)

Sign

Sign



Print

Final Plat of WOLFE'S CORNER A Consolidation of Lots 27 and 28 WOODCREST ESTATES RESUBDIVISION Rolla, Missouri

DESCRIPTION

All of Lots 27 and 28 of WOODCREST ESTATES RESUBDIVISION, Rolla, Missouri, containing 0.64 acre, more or less, per plat of survey J-4455, dated April 14, 2022, by CM Archer Group, P.C.

construction permits have been issued by the City of

Rolla, Missouri and that it is understood by the

undersigned that no such permits shall be issued for any

lots herein platted until the completion of all public

improvements appertaining to such lots or until a cash

bond equal to the reasonable costs of completing such

public improvements has been received and approved

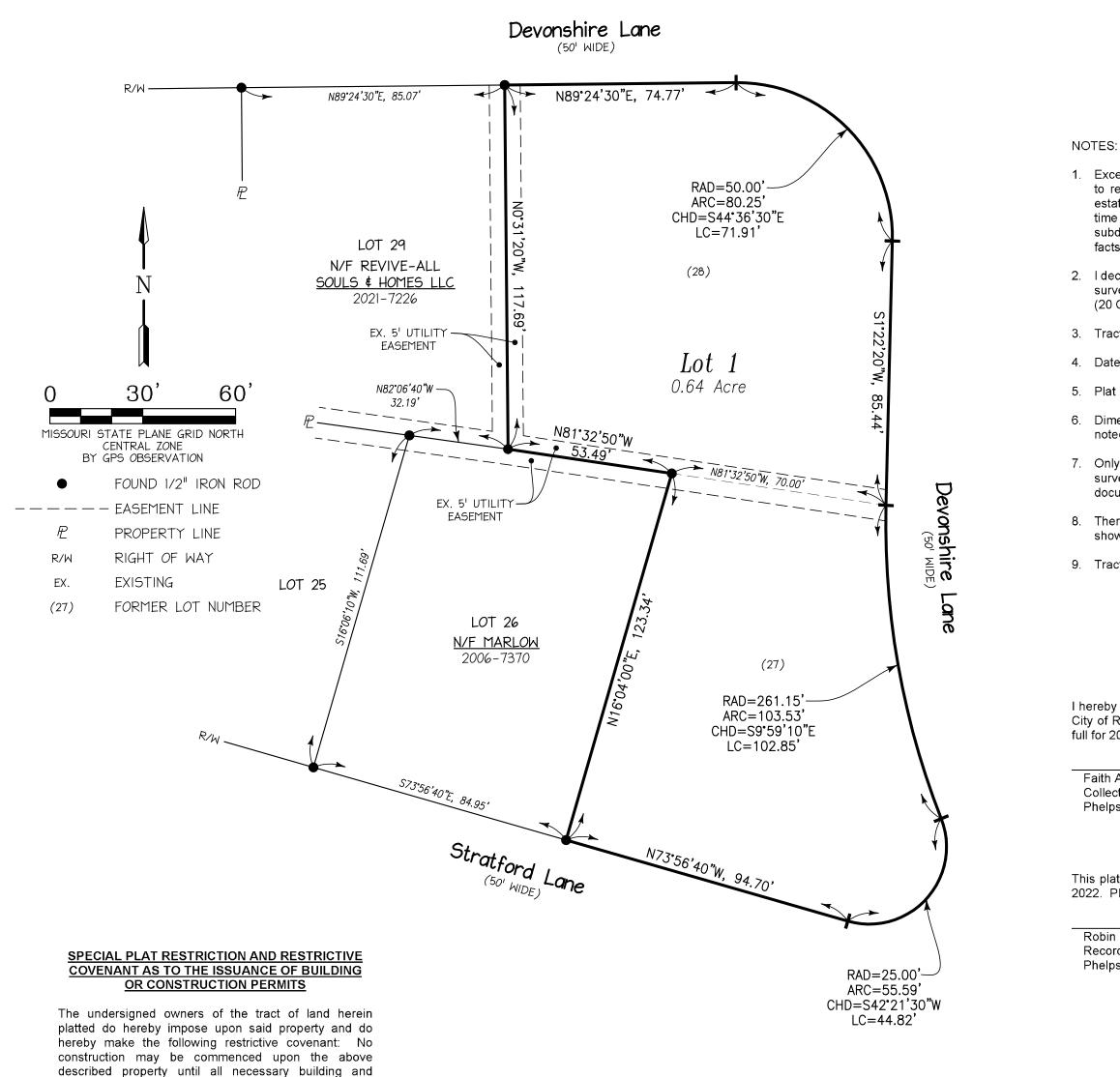
by the City of Rolla, Missouri. The above mentioned

public improvements shall be completed pursuant to the

agreement between the undersigned and the City of Rolla, Missouri for the completion of such improvements

as required by this article of the City Code of Rolla,

Missouri.



I, SYLVESTER FARRIS FURSE, IV, do hereby certify that this plat was prepared under my supervision from an actual survey of the land herein described prepared by Archer-Elgin Surveying and Engineering, LLC dated April 14, 2022 and signed by Sylvester Furse, L.S. No. 2011017288 and that corner monuments and lot corner pins shown hereon were placed under the personal supervision of Sylvester Furse, L.S. No. 2011017288 in accordance with this article of the City Code of Rolla, Missouri.

CERTIFICATE OF OWNERSHIP AND DEDICATION

Carrie Wolfe, single, hereby certifies that she is the owner of the property described and shown hereon, which property is located within the subdivision regulation jurisdiction of the City of Rolla, that she has caused this property to be platted as shown hereon and that said property shall be known and designated as "WOLFE'S CORNER." Carrie Wolfe, single, hereby freely adopts this plan of subdivision and dedicates to public use forever all easements shown upon this plat.

Dedicator does further grant to all political subdivisions and public and franchised utility companies providing utility services to the land described on this plat the right to install and maintain electrical, water, telephone, cable television, sanitary sewer, storm sewer, gas and fiber optic lines within and along those places which are designated as utility easements on this plat.

DATED:	, 2022
	,
STATE OF MISSOURI	

COUNTY OF PHELPS)

On this ____ day of ___ ___, 2022 before me appeared Carrie Wolfe, single, to me known to be the person described in and who executed the same as their free act and deed.

IN TESTIMONY WHEREOF, I have hereunto set my hand and affixed my official seal in the county and state aforesaid, this _____ day of _____ ___, 2022. My Commission Expires:

NOTARY PUBLIC

Carrie Wolfe

"DEDICATOR"

IMPROVEMENT ACCEPTANCE

Approved subject to construction of improvements in accordance with development plans on file with the City of Rolla. This plat meets current subdivision codes of the City of Rolla.

Steve Hargis, PE Director of Public Works

Rodney Bourne, PE General Manager Rolla Municipal Utilities

Floyd Jernigan Parks Director

Date

Date

Date

PLANNING & ZONING APPROVAL

Approved this _____ day of _____, 2022.

Don Brown, Chairman Planning & Zoning Commission

Steve Flowers

Interim Community Development Director

ACKNOWLEDGMENT OF APPROVAL BY CITY COUNCIL


This is to acknowledge that the City Council of the City of Rolla, Missouri has, by ordinance duly adopted, approved this plat and has authorized the same to be filed for record in the Office of the Recorder of Deeds, Phelps County, Missouri.

Louis J. Magdits IV Mayor, City of Rolla Date

Attest:

Lorri Thurman

J4455



SFF

1. Except as specifically stated or shown on this plat, this survey does not purport to reflect any of the following which may be applicable to the subject real estate: easements, other than possible easements which were visible at the time of making of this survey; building setback lines; restrictive covenants; subdivision restrictions; zoning or other land-use regulations, and any other facts which an accurate and current title search may disclose.

2. I declare that to the best of my professional knowledge and belief, this plat and survey meets the current "Missouri Standards for Property Boundary Surveys" (20 CSR 2030-16).

3. Tract is classified Urban (20 CSR 2030-16.040).

4. Date of field work: April 8, 2022

5. Plat represents a survey of lands described at 2020-2162 and 2021-5731.

6. Dimensions shown are measured. For record dimensions, see document(s) noted

7. Only the record documents noted hereon were provided to or discovered by surveyor. No abstract, current title commitment nor other record title documentation was provided surveyor.

8. There are structures and improvements located on this tract which are not shown hereon

9. Tract is zoned R-1, Single Family Residential.

COUNTY & CITY TAX RELEASE

I hereby certify that all property taxes levied by the County of Phelps and the City of Rolla against the real estate described on this plat have been paid in full for 2021 and all prior years.

Faith Ann Barnes Collector of Revenue Phelps County, Missouri Date

RECORDER'S CERTIFICATE

This plat was filed for record in my office on this _____ day of _____ 2022. Plat filed at Cabinet _____, Number _____

Robin Kordes Recorder of Deeds Phelps County, Missouri Date

CHK'D

Date

April 14, 2022



Subject:	University Fraternity Subdivision No. 3: a Minor Subdivision Final Plat to combine six lots into one lot and vacate utility easements.
Background:	The University of Missouri owns almost all the properties in the University Fraternity Subdivision No. 2 plat. The university is planning to begin construction of the relocated

General Services building. Ordinarily, the university is not subject to approvals from the city, such as for permits, subdivision, or zoning. However, in this case the lots to be used for construction are encumbered by utility easements. The applicant has chosen to combine the lots by platting, as well as vacating the easements.

The easements have never been used for utilities, as they were intended for serving individual lots as they developed. Any additional easements needed for the development are planned to be dedicated at a later time.

Application and Notice:

Applicant/Owner -	Curators of the University of Missouri
Public Notice -	https://www.rollacity.org/agenda.shtml
City Council Date -	June 20, 2022

June 14, 2022

Property Details:

Meeting Date:

Current zoning -	GI, Government and Institutional
Current use -	Recreation and service areas for the university
Land area -	Lot 1: 10.22 acres

Public Facilities/Improvements:

Streets - Sidewalks -	The subject property has frontage on Fraternity Circle and Fraternity Drive, both private streets maintained by the university. No sidewalks are located adjacent to the property.
Utilities -	The subject property should have access to all needed utilities.
Comprehensive Plan:	The Comprehensive Plan designates the subject property as being appropriate for Public and Institutional uses.
Discussion:	The proposed plat appears to meet all zoning and subdivision requirements. Approval of the plat would also vacate certain utility easements.

Findings:

- 1. The proposed minor subdivision would combine six lots into one large lot.
- 2. The easements to be vacated are not needed.
- 3. The plat appears to be in compliance with all applicable zoning, subdivision, and other requirements.

Alternatives:

- 1. Find the request meets all applicable requirements and recommend the City Council approve the request.
- 2. Find that the request could meet all applicable requirements with the imposition of reasonable conditions and recommend that the City Council conditionally approve the request.
- 3. Find that the request does not meet all applicable requirements and recommend that the City Council deny the request.
- 4. Find that additional information and discussion is needed prior to making a recommendation and table the request to a certain date.

Prepared by:Tom Coots, City PlannerAttachments:Area Map, Application, Plat







Project Information:

Case No: SUB22-06 Location: Fraternity Circle Applicant: Curators of University of Missouri Request:

Minor Subdivision to combine six lots into one lot and vacate utility easements



For More Information Contact:

Tom Coots, City Planner tcoots@rollacity.org

> (573) 426-6974 901 North Elm Street City Hall: 2nd Floor 8:00 – 5:00 P.M. Monday - Friday

Sign Envelope ID: F46649EE-DB39-4590-8824-F703C5C8D659	d ck # 218382
City of 5 7 3 - 3 6 4 - 5 3 3 3 + w w w .	COMMUNITY DEVELOPMENT DEPARTMENT 901 North Elm St Rolla, MO 65401 P.O. Box 979 rollacity.org/comdev
SUBDIVISION	
Contact Information:	Property/Request Information:
Property Owner: Missouri S&T Name(s) 901 Facilities Avenue Mailing Address Rolla, MO 65401 City, State, Zip (573) 341-6368 Phone garrettja@mst.edu	Request: Sketch Plat Major Subdivision X Minor Subdivision Replat Subdivision Variance Vacation of ROW/easement
Email	vacant lots on Fraternity Drive
Agent/Applicant (If Different Than Property Owner):	Property Address/Location GI-Missouri S&T Government and Institutional
Name	Property Zoning
Mailing Address	6 existing 1 proposed
City, State, Zip	Number of existing and new lots proposed
Phone	UNIVERSITY FRATERNITY SUBDIVISION NO.3 Name of Subdivision

APPLICATION CHECKLIST:

Þ	Completed Application Form	4
Applican	Agent Letter (If Applicable)	MAS
cant Checks Boxes	 Filing Fee - \$300 (Major Subdivision); \$100 (Minor Subdivision/Replat); \$350 (Subdivision Variance) + Recording Fee (\$44 or \$69) Improvement Plans (Final Plats only; 1 paper copy and pdf version) Plat (5 paper copies and pdf version) or Vacation Exhibit Letter of Request (Subdivision Variance only) 	Z ♂ Z √ D Staff Verifie

OFFICE USE ONLY: 6.14.33 Case No: SUB31-06 DRC Meeting Date: 6.7.33 PC Hearing Date: 6.30.33/7.5.32 Submission Date: 6.10.33 Advertise By: --- CC Hearing Date: 6.30.33/7.5.32

UPDATED 8/1/2019

INFORMATION:

(Optional) Sketch Plats must include the following information (Section 42-32.1):

- 1. Proposed subdivision name, contact information for property owner, north arrow, scale, date.
- 2. Location map, general dimensions of property lines, existing easements, ROW's, buildings, cemeteries, watercourses, flood areas, contours, ect.
- 3. Name, location, dimensions of existing streets; name, width, classification or proposed streets and alleys.
- 4. Existing utilities and stormwater management facilities on and adjacent to property.
- 5. Location, dimensions, and configuration of proposed lots.
- 6. Location and general layout of proposed water and sewer lines.

Preliminary Plats must include the following information (Section 42-32.2):

1. Legal description and boundary line.

- 2. Name and location of adjoining existing subdivisions, streets, ROW widths, alleys, property lines, ect.
- 3. Proposed streets with width, centerline, grade, length; dimensions of easements and alleys, ect.
- 4. Existing property lines, buildings, and utilities.
- 5. Arrangement, location, dimensions of proposed lots with area, line bearings, angles, and setbacks.
- 6. Location, dimensions, and area of land to be dedicated or reserved for common ownership.
- 7. Contour lines, water courses, ravines, culverts, bridges, ponds, ect.
- 8. Proposed sewer lines, storm sewer lines, drainage facilities, bridges, ect. and easements

Final Plats must include the following information (Section 42-32.3):

- 1. Items shown on Preliminary Plat except contours, land features, street grades, and utilities.
- 2. Plat restrictions and restrictive covenants regarding building permits.
- 3. Dedication deeding for easements, streets, alleys, parkland, ect.
- 4. Access limitation and improvement acceptance notes.
- 5. Planning and Zoning Commission and City Council approval.
- 6. City and County tax release.
- 7. Surveyors and Recorders Certificate.

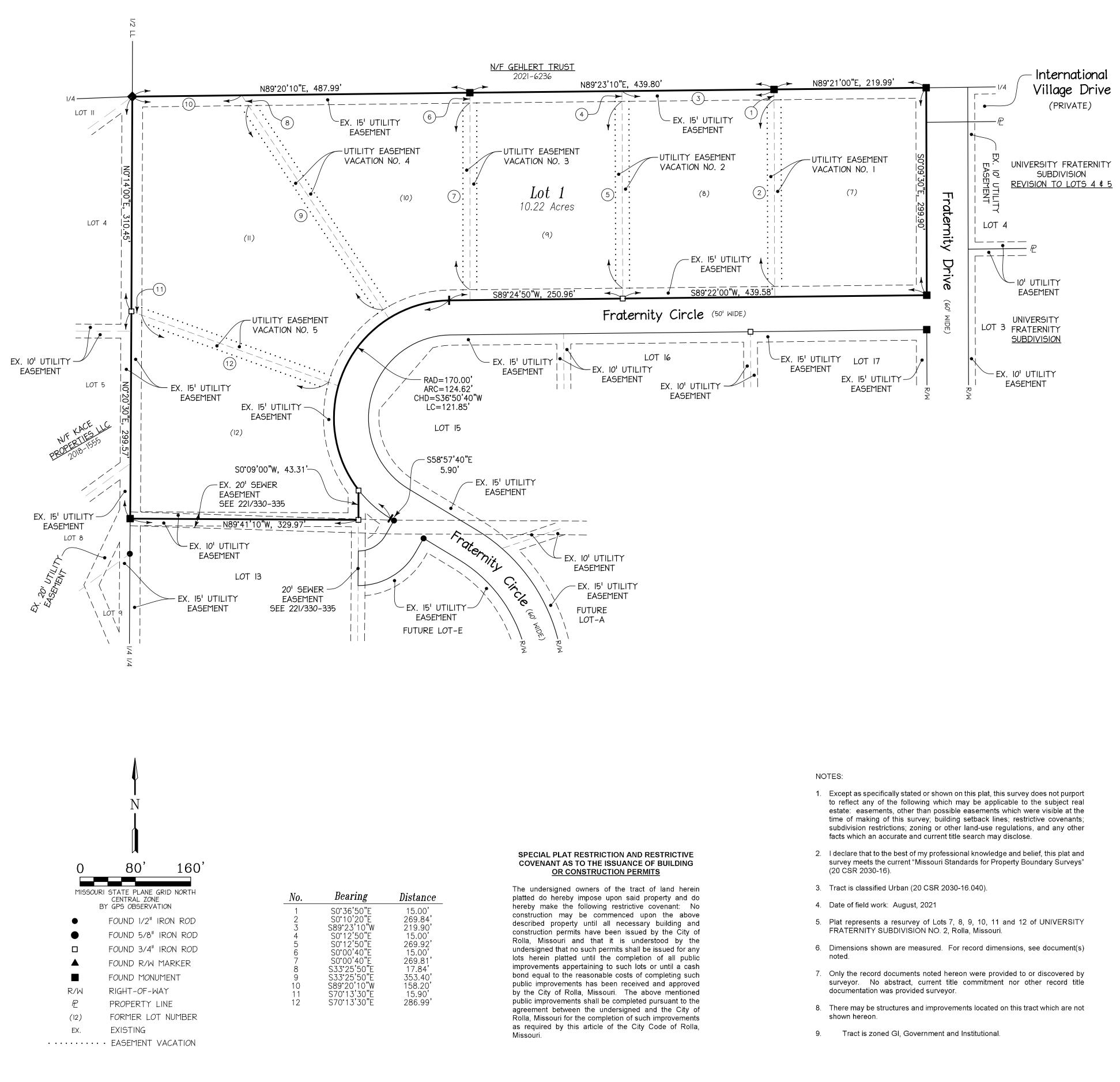
Note: A Major Subdivision must include a Preliminary Plat. A Major Subdivision is a subdivision which creates (5) or more lots and/or requires the extension of streets.

Vacations of rights-of-way or easements must include a Vacation Exhibit which shows property lines, buildings, utilities or public infrastructure within 30 feet of the area to be vacated. Property lines and building locations must be based on a survey. Utility locations may be from field observations, GIS, utility companies, and/or field markings.

Acknowledgement and Authorization:

The owner(s) understand and agree that the application will be placed on hold until a complete application and all required items on the checklist are received. The owner(s) understand and agree to permitting employees of the City of Rolla to enter the subject property for purposes of posting a yard sign(s), retrieving the yard sign(s), taking photographs of the property/building(s), and investigating the property for pertinent information related to the request. Should ownership of the property change after the application is submitted, authorization is required from the new owner to continue with the review of the request, or the request will be withdrawn from consideration. The undersigned understands that refunds may be provided if the request is withdrawn prior to the Planning Commission hearing, less any costs already incurred.

Property Owner(s):		Applicant/Agent (If Different From Owner)		
Kevin Hogg	Kevin Hogg			
Sign	Print		Sign	Print
Sign	Print	-	Sign	Print



Final Plat of UNIVERSITY FRATERNITY SUBDIVISION NO. 3

Being a Consolidation of Lots 7, 8, 9, 10, 11 and 12 of UNIVERSITY FRATERNITY SUBDIVISION NO. 2 Rolla, Phelps County, Missouri

UTILITY EASEMENT VACATION NO. 1

A fractional part of Lots 7 and 8 of UNIVERSITY FRATERNITY SUBDIVISION NO. 2, said fractional part lying 10.0 feet on each side of the following described line: Commencing at the Northwest Corner of Lot 7 of said UNIVERSITY FRATERNITY SUBDIVISION NO. 2; thence South 0°10'20" East, 15.00 feet along the West line of said Lot 7 to the South line of an existing 15.0 foot easement, the point of beginning of the hereinafter described line: Thence continuing South 0°10'20" East, 269.84 feet along the aforesaid West line of Lot 7 to the North line of an existing 15.0 foot easement, the ending point of said line. Per plat of survey J-4464, dated April 14, 2022, by CM Archer Group, P.C.

UTILITY EASEMENT VACATION NO. 2

A fractional part of Lots 8 and 9 of UNIVERSITY FRATERNITY SUBDIVISION NO. 2, said fractional part lying 10.0 feet on each side of the following described line: Commencing at the Northwest Corner of Lot 8 of said UNIVERSITY FRATERNITY SUBDIVISION NO. 2; thence South 0°12'50" East, 15.00 feet along the West line of said Lot 8 to the South line of an existing 15.0 foot easement, the point of beginning of the hereinafter described line: Thence continuing South 0°12'50" East, 269.92 feet along the aforesaid West line of Lot 8 to the North line of an existing 15.0 foot easement, the ending point of said line. Per plat of survey J-4464, dated April 14, 2022, by CM Archer Group, P.C.

UTILITY EASEMENT VACATION NO. 3

A fractional part of Lots 9 and 10 of UNIVERSITY FRATERNITY SUBDIVISION NO. 2, said fractional part lying 10.0 feet on each side of the following described line: Commencing at the Northwest Corner of Lot 9 of said UNIVERSITY FRATERNITY SUBDIVISION NO. 2; thence South 0°00'40" East, 15.00 feet along the West line of said Lot 9 to the South line of an existing 15.0 foot easement, the point of beginning of the hereinafter described line: Thence continuing South 0°00'40" East, 269.81 feet along the aforesaid West line of Lot 9 to the North line of an existing 15.0 foot easement, the ending point of said line. Per plat of survey J-4464, dated April 14, 2022, by CM Archer Group, P.C.

A fractional part of Lots 10 and 11 of UNIVERSITY FRATERNITY SUBDIVISION NO. 2, said fractional part lying 10.0 feet on each side of the following described line: Commencing at the Northwest Corner of Lot 10 of said UNIVERSITY FRATERNITY SUBDIVISION NO. 2; thence South 33°25'50" East, 17.84 feet along the westerly line of said Lot 10 to the South line of an existing 15.0 foot easement, the point of beginning of the hereinafter described line: Thence continuing South 33°25'50" East, 353.40 feet along the aforesaid westerly line of Lot 10 to the northwesterly line of an existing 15.0 foot easement, the ending point of said line. Per plat of survey J-4464, dated April 14, 2022, by CM Archer Group, P.C.

A fractional part of Lots 11 and 12 of UNIVERSITY FRATERNITY SUBDIVISION NO. 2, said fractional part lying 10.0 feet on each side of the following described line: Commencing at the Southwest Corner of Lot 11 of said UNIVERSITY FRATERNITY SUBDIVISION NO. 2; thence South 70°13'30" East, 15.90 feet along the southerly line of said Lot 11 to the East line of an existing 15.0 foot easement, the point of beginning of the hereinafter described line: Thence continuing South 70°13'30" East, 286.99 feet along the aforesaid southerly line of Lot 11 to the westerly line of an existing 15.0 foot easement, the ending point of said line. Per plat of survey J-4464, dated April 14, 2022, by CM Archer Group, P.C.

> I, SYLVESTER FARRIS FURSE, IV, do hereby certify that this plat was prepared under my supervision from an actual survey of the land herein described prepared by Archer-Elgin Surveying and Engineering, LLC. dated April 14, 2022 and signed by Sylvester Furse L.S. No. 2011017288 and that corner monuments and lot corner pins shown hereon were placed under the personal supervision of Sylvester Furse, L.S. No. 2011017288 in accordance with this article of the City Code of Rolla, Missouri.

COUNTY & CITY TAX RELEASE

I hereby certify that all property taxes levied by the County of Phelps and the City of Rolla against the real estate described on this plat have been paid in full for 2021 and all prior years.

Faith Ann Barnes Collector of Revenue Phelps County, Missouri

RECORDER'S CERTIFICATE

This plat was filed for record in my office on this _____ day of ____ 2022. Plat filed at Cabinet _____, Number _____.

Robin Kordes Recorder of Deeds Phelps County, Missouri

DESCRIPTION

All of Lots 7, 8, 9, 10, 11 and 12 of UNIVERSITY FRATERNITY SUBDIVISION NO. 2, Rolla, Missouri, containing 10.22 acres, more or less, per plat of survey J-4464, dated April 14, 2022, by CM Archer Group, P.C.

UTILITY EASEMENT VACATION NO. 4

UTILITY EASEMENT VACATION NO. 5

Date

Date

CERTIFICATE OF OWNERSHIP AND DEDICATION

The Curators of the University of Missouri hereby certifies that it is the owner of the property described and shown hereon, which property is located within the subdivision regulation jurisdiction of the City of Rolla, that they have caused this property to be platted as shown hereon and that said property shall be known and designated as "UNIVERSITY FRATERNITY SUBDIVISION NO. 3." The Curators of the University of Missouri hereby freely adopts this plan of subdivision and dedicates to public use forever all streets, right of ways and easements shown upon this plat.

Dedicator does further grant to all political subdivisions and public and franchised utility companies providing utility services to the land described on this plat the right to install and maintain electrical, water, telephone, cable television, sanitary sewer, storm

	,	2022		The Curators of the University of Missouri
			By:	-
			₿у.	(signature)
Attest:				(name and title)
				"DEDICATOR"
(signature)				DEDIONTOR
(name and title)				
()				
STATE OF MISSOUF	RI)) SS.			
On this	day of to me perso	nallv kno	wn. who	, 2022 before me appeared o, being by me duly sworn did say
That they are the and that said instrume be the free act and de IN TESTIMON seal in the county and	ent was signed in eed of said Curat Y WHEREOF, I d state aforesaid,	for their bel ors of the have here the day a	the Cur nalf, and Univers eunto se and year	ators of the University of Missour d acknowledged said instrument to sity of Missouri. et my hand and affixed my officia r first above written.
	n Expires:			ARY PUBLIC
		VEMENT	۵۰۰۴	ΡΤΔΝΟΕ
Approved si				vements in accordance with
development		ith the C		olla. This plat meets current
Steve Harg				Date
Director of	Public Works			
Rodney Bo				Date
General Ma Rolla Muni	anager cipal Utilities			
Floyd Jerni	igan			Date
Parks Dire				Dute
PL	ANNING & ZON	ING APP	ROVAL	
	s day of			
	,		,	
	n, Chairman Zoning Commis	sion		
Steve Flow Community	vers y Development D	irector		
has, by ordir	nance duly adop filed for record i	ted, appro	oved thi	of the City of Rolla, Missouri s plat and has authorized the le Recorder of Deeds, Phelps
				Date
Louis J. Ma Mayor, City	agdits IV y of Rolla			
Louis J. Ma Mayor, City Attest:	agdits IV y of Rolla			
Mayor, City	y of Rolla			



⁶ April 14, 2022

SFF



Meeting Date: June 14, 2022

Subject:Map Amendment (rezoning): 1306 Hwy 72 East from the C-1, Neighborhood
Commercial district to the C-2, General Retail district.

Background: The applicant intends to lease a portion of the subject property and construct a paved display area for their used car dealership, which is adjacent to the subject property. The car dealership is on property which is zoned C-2, General Retail. The C-2 district allows for a car dealership, however, the area to be leased is on a property which is zoned C-1, Neighborhood Commercial. The C-1 district does not allow for the car dealership use.

Application and Notice:

Applicant-	Cary Mendenhall of Carmart
Owner -	Jose Lopez of Los Arcos Mexican Food and Tequila Bar, LLC
Public Notice -	Letters mailed to property owners within 300 feet; Legal ad in the Phelps County Focus;
	signage posted on the property; https://www.rollacity.org/agenda.shtml
City Council Date -	June 20, 2022

Property Details:

Current zoning -	C-1, Neighborhood Commercial to the C-2, General Retail
Current use -	Vacant
Proposed use -	Car dealership display area
Land area -	About 3.2 acres

Public Facilities/Improvements:

Streets - Sidewalks - Utilities -	The subject property has frontage on Hwy 72 East, a Major Arterial road. Sidewalks are located adjacent to the property. The subject property should have access to all needed public utilities.
Comprehensive Plan:	The Comprehensive Plan designates the property as being appropriate for Neighborhood and Community Commercial uses.
Discussion:	The property is adjacent to C-2 zoned property. The vicinity has a mixture of C-1, C-2 and C-3 zones along Hwy 72. Screening and buffering is required for the development adjacent to the residential areas, however, an existing mature tree hedge row should accomplish most of the buffering and screening.

Rezoning Approval Criteria:

A rezoning application must be reviewed to ensure that the following criteria are considered:

- 1. Consistency with the intent of the adopted Comprehensive Plan;
- 2. Changed or changing conditions in the neighborhood;
- 3. Compatibility with the uses permitted in the immediate vicinity;
- 4. Adequacy or availability of utility service and facilities;
- 5. Impacts on vehicular and pedestrian traffic safety;
- 6. Correction of an error in the application of this Article;
- 7. Viability of economic uses of the subject property if the proposed rezoning is denied; and
- 8. Relevant information submitted at the public hearing.

Findings:

- 1. The Comprehensive Plan does designate the subject property as being appropriate for Neighborhood and Community Commercial uses.
- 2. The property is adjacent to property which is zoned C-2, General Retail.
- 3. The vicinity along Hwy 72 East has a mixture of C-1, C-2, and C-3 commercial zoning.
- 4. The rezoning would allow for the proposed car dealership display area.

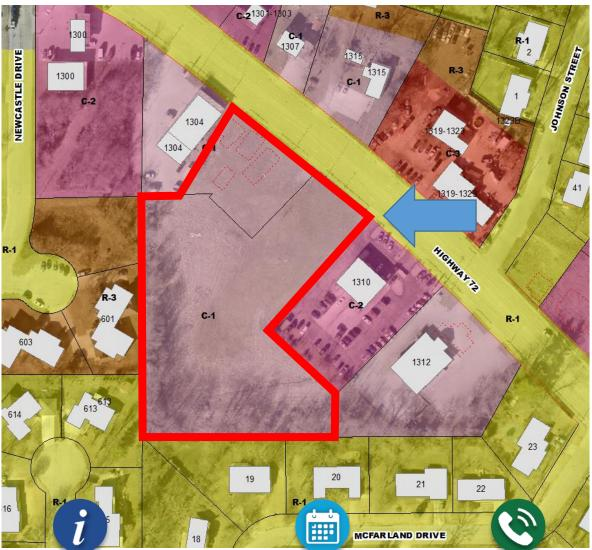
Alternatives:

- 1. Find the request meets the criteria for approval and recommend the City Council approve the request for a map amendment (rezoning) of the subject property.
- 2. Find that the proposed map amendment (rezoning) is not an appropriate use for the property and recommend that the City Council deny the request.
- 3. Find that additional information and discussion is needed prior to making a recommendation and table the request to a certain date.

Prepared by:	Tom Coots, City Planner
Attachments:	Public Notice Letter, Application



PUBLIC NOTICE



Project Information:

Case No: Location: Applicant: Request:

ZON22-02 1306 Hwy 72 East Car Mart

Rezoning from C-1 to the C-2, General Commercial district.

Public Hearings:

Planning and Zoning Commission June 14, 2022 5:30 PM City Hall: 1st Floor

City Council June 20, 2022 6:30 PM City Hall: 1st Floor

For More Information Contact:

Tom Coots, City Planner tcoots@rollacity.org

> (573) 426-6974 901 North Elm Street City Hall: 2nd Floor 8:00 – 5:00 P.M. Monday - Friday



Who and What is the Planning and Zoning Commission?

The Planning and Zoning Commission is an appointed group of citizens from Rolla who are charged with hearing and deciding land use applications, such as zoning and subdivisions. The Commission takes testimony and makes a recommendation to the City Council.

What is a Rezoning (Map Amendment)?

A Rezoning is a request to change the zoning of a property from one zoning district to another. Usually a rezoning would allow for a property to be used differently than in the past, or may allow for development or redevelopment.

What is Zoning?

The City of Rolla has adopted zoning regulations that divide the city into separate areas that allow for specified uses of property. For example, generally only residential uses are allowed in residential zones; commercial uses in commercial zones; etc..

How Will This Impact My Property?

Each case is different. Adjacent properties are more likely to be impacted. Please contact the Community Development Office at (573) 426-6974 if you have any questions.

What If I Have Concerns About the Proposal?

If you have any concerns or comments, please try to attend the meeting. You may learn details about the project at the meeting. You will be given an opportunity to ask questions or make comments.

You do have the right to gather signatures for a petition. If a petition is received by 30% of the land owners (by land area) within 185 feet of the subject property, such request would require approval of 2/3 of the City Councilors. Please contact the Community Development Office for a property owner list.

What If I Cannot Attend the Meeting?

Please try to attend the meeting if you have any questions or concerns. However, if you are unable to attend the meeting, you may provide written comments by letter or email. These comments will be presented to the Board.

What If I Have More Questions?

Please contact the Community Development Office if you have any additional questions.

LEGAL DESCRIPTION

All of Lot 3 of The Steak Company Subdivision, Rolla, Missouri, AND, a fractional part of the Southeast Quarter of the Southeast Quarter of Section 12, and, a fractional part of the Northeast Quarter of the Northeast Quarter of Section 13, all in Township 37 North, Range 8 West of the 5th P.M. described as follows: Beginning at the Northwest Corner of the Northeast Quarter of the Northeast Quarter of said Section 13, also being the northwest corner of the aforesaid Lot 3 of The Steak Company Subdivision; thence North 88°58'20" East, 56.02 feet along the North line of said Northeast Quarter of the Northeast Quarter to the southeast corner of a parcel described in Phelps County Deed Records at Document No. 9304604; thence North 31°45' East, 177.50 feet along the easterly line of said Document No. 9304604 parcel to the southwesterly right of way of Missouri Highway 72; thence South 51°48'50" East, 134.08 feet, and, southeasterly, 164.83 feet along the arc of a curve, concave southwesterly with a radius of 2819.93 feet, the chord of which is South 50°08'20" East, 164.80 feet, all along said southwesterly right of way to the northeast corner of the aforesaid Lot 3 of The Steak Company Subdivision; thence South 41°28' West, 258.00 feet, and, South 47°26' East, 157.00 feet, and, South 0°18'40" West, 71.95 feet, all along the easterly line of said Lot 3 to its southeast corner; thence North 89°48'40" West, 326.18 feet along the South line of said Lot 3 to its southwest corner, also being a point on the West line of the aforesaid Northeast Quarter of the Northeast Quarter of Section 13; thence North 0°04' East, 406.98 feet along the West line of said Lot 3 and along said West line of the Northeast Quarter of the Northeast Quarter to the point of beginning. Above described tract contains 3.31 acres, more or less.





PUBLIC NOTICE

	pol ck # 217313
City of ROLLA 573-364-5333 + www.	COMMUNITY DEVELOPMENT DEPARTMENT 901 North Elm St Rolla, MO 65401 P.O. Box 979 rollacity.org/comdev
	APPLICATION Property/Request Information:
Contact Information: Property Owner: Jose Lofez Name(s) IZIZ B E State Rt 72 Mailing Address Rolla Mo 65461 City, State, Zip 501-352 77 75 Phone Ioferminandal 30 gmail.com Email Agent/Applicant (If Different Than Property Owner): Car Mart (Cary Mendenhall) Name Z4750 State Rt P Mailing Address St. Sames Mo 65559 City, State, Zip ST3-261-1580 Phone Mendenhall performance horses Demail. Email	Property/Request momentation. Request: X Rezoning Planned Unit Development Conditional Use Permit Annexation Text Amendment Image: Image
APPLICATIO	
Application Form Agent Letter (If Applicable) Filing Fee \$375 (Rezoning/CUP); \$475 \$62.50 (Annexation for adv Legal Description (Unplatted and Irreg Site Plan (If Applicable) Letter of Request/Project Report (If Applicable)	

OFFICE USE ONLY:

UPDATED 8/1/2019 PC Hearing Date: 6.14.33CC Hearing Date: 6.30.33/7.5.33DRC Meeting Date: 5.17.22 Case No: 201 22-00 5.19.22 Submission Date: 5.12.22 Advertise By:

INFORMATION:

Rezonings (Map Amendments) are reviewed to meet the following criteria:

- 1. Consistency with the intent of the Rolla Comprehensive Plan.
- 2. Changed or changing conditions in the neighborhood.
- 3. Compatibility with other properties in the immediate vicinity.
- 4. Adequacy of utility service and facilities.
- 5. Impact on vehicular and pedestrian traffic safety.
- 6. Correction of an error in the application of the zoning regulations.
- 7. Viability of economic use of the subject property if rezoning is denied.
- 8. Relevant information received at the public hearing.

PUD's (Planned Unit Developments) are reviewed to meet the following goals:

- 1. Implementation of the Rolla Comprehensive Plan.
- 2. Efficient use of land to protect/preserve natural features of the land.
- 3. Harmonious and coherent site and building design to create a sense of place.
- 4. Direction of development to existing or proposed transportation and utility facilities.

CUP's (Conditional Use Permits) are reviewed to meet the following standards:

- 1. Compliance with zoning district regulations.
- 2. Impact to traffic or pedestrian safety and mitigation.
- 3. Not dominating the immediate neighborhood.
- Provision of adequate parking facilities.
- 5. Adequacy of utilities and drainage facilities.
- 6. Compatibility with surrounding vicinity.

Annexation requests must include a notarized petition that includes the following statements:

- 1. That the all property owners or agents have signed the application.
- 2. That the property is not part of any incorporated municipality and is contiguous to the city of Rolla limits.
- 3. That the applicants request to be annexed as authorized by RSMo. Section 71.012.

Text Amendment requests must include a letter/report with includes the following:

- 1. Reasons for amending the codes and demonstrating that the request serves the general welfare and preserves the community interest.
- 2. Proposed modifications with proposed language in <u>underline</u> and language to be removed in strikethrough.

Acknowledgement and Authorization:

The owner(s) understand and agree that the application will be placed on hold until a complete application and all required items on the checklist are received. The owner(s) understand and agree to permitting employees of the City of Rolla to enter the subject property for purposes of posting a yard sign(s), retrieving the yard sign(s), taking photographs of the property/building(s), and investigating the property for pertinent information related to the request. Should ownership of the property change after the application is submitted, authorization is required from the new owner to continue with the review of the request, or the request will be withdrawn from consideration. The undersigned understands that refunds may be provided if the request is withdrawn prior to the Planning Commission hearing, less any costs already incurred.

Property Owner(s):

- Jose Lopez

Applicant/Agent (If Different From Owner)

Gro Addell Cary D. Mendenhall

Sign

Print

Sign

Print



Meeting Date: June 14, 2022

Vacation of the remainder of Spring Street, north of 13th Street; a portion of 13th Street, Subject: between Spring Street and Bishop Avenue; and the remainder of an alley between Spring Street and Bishop Ave and 13th Street and University Dr.

The applicant seeks to vacate the subject streets and alley to allow for the construction **Background:** of a parking lot. The university has acquired the adjacent properties, except the Dairy Queen. The street adjacent to the Dairy Queen property is not proposed to be vacated at this time, however, the remainder of the street is requested to be vacated.

Application and Notice:

Applicant/Owner -	Curators of the University of Missouri
Public Notice -	Letters mailed to impacted property owners; Legal ad in the Phelps County Focus;
	https://www.rollacity.org/agenda.shtml
City Council Date -	June 20, 2022

Property Details:

Land area -Approximately 25,700 sq. ft. to be vacated

Public Facilities/Improvements:

Streets -	13 th Street and Spring Street are local streets.
Utilities -	Various utilities are located in the area to be vacated. A utility easement will be retained
	if the request is approved.

Comprehensive Plan: The Comprehensive Plan does not provide guidance on street vacations. The University Drive relocation and subsequent property acquisitions by the university for their Campus Master Plan have made the streets unneeded.

Discussion: The streets are no longer needed for circulation. The utilities are intended to remain at this time within a retained utility easement. If the utilities are relocated or abandoned, the easement could be vacated at a future date. The portion of 13th Street adjacent to the Dairy Queen property will remain at this time, as the street provides access to that property.

Findings:

- 1. Utilities are located in the area requested to be vacated; a utility easement will be retained.
- 2. No objections to the request were received by any utility companies.
- 3. The streets and alley are no longer needed for access or circulation.

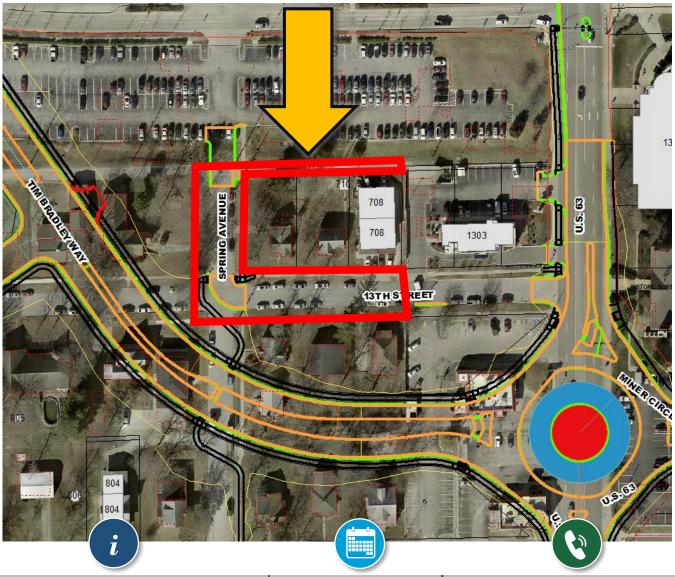
Alternatives:

- 1. Recommend the City Council approve the request to vacate the streets and alleyway and retain the area as a utility easement.
- 2. Find that request is not appropriate recommend that the City Council deny the request.
- 3. Find that additional information and discussion is needed prior to making a recommendation and table the request to a certain date.

Prepared by:Tom Coots, City PlannerAttachments:Application, Public Notice, Exhibit



PUBLIC NOTICE



Project Information:

Case No: VAC22-01 Location: Adjacent to 708 E 13th Street Applicant: Curators of University of Missouri Request:

Vacation of a portion of the alley between Spring, Bishop, 13th, and University Dr; and the remainder of Spring north of 13th; and a portion of 13th between Spring and Bishop. **Public Hearings:**

Planning Commission June 14, 2022 5:30 PM City Hall: 1st Floor

City Council June 20, 2022 6:30 PM City Hall: 1st Floor For More Information Contact:

Tom Coots, City Planner tcoots@rollacity.org

> (573) 426-6974 901 North Elm Street City Hall: 2nd Floor 8:00 – 5:00 P.M. Monday - Friday

What is a Vacation?

A vacation is an application to vacate (or remove) all or a portion of a right-of-way adjacent to a property or an easement on a property. The right-of-way or easement must be found to no longer serve any current or future purpose.

What is a Right-of-Way?

In the context of a vacation application, a right-of-way refers to the area which has been dedicated to the City – usually for a public street. An easement is a portion of land that has granted the City the right to use a private property for some public purpose – usually for utilities, drainage, or access.

How Will This Impact My Property?

Each case is different. Adjacent properties are more likely to be impacted. Please contact the Community Development Office at (573) 426-6974 if you have any questions.

What If I Have Concerns About the Proposal?

If you have any concerns or comments, please try to attend the meeting to learn details about the project. You will be given an opportunity to ask questions or make comments regarding the case.

What If I Cannot Attend the Meeting?

Please try to attend the meeting if you have any questions or concerns. However, if you are unable to attend the meeting, you may provide written comments by letter or email. These comments will be presented to the Board.

What If I Have More Questions?

Please contact the Community Development Office if you have any additional questions.

LEGAL DESCRIPTION

A fractional part of Spring Avenue, and, a fractional part of 13th Street in TOWNSEND ADDITION, Rolla, Missouri, AND, a fractional part of a 12.0 foot wide alley in Block 2 of TOWNSEND ADDITION, Rolla, Missouri more particularly described as follows:

Beginning at the Southeast Corner of Lot 4, Block 2 of said TOWNSEND ADDITION; thence South 88°24'00" West, 128.64 feet, and, South 88°10'30" West, 127.03 feet, all along the South lines of Lots 4, 5 and, Block 2 of said TOWNSEND ADDITION and along the South line of Vacation Ordinance No. 3609 for part of Spring Avenue to the southeast corner of Lot 1, Block 3 of said TOWNSEND ADDITION; thence South 0°26'20" West, 12.00 feet to the northeast corner of Lot 12, Block 3 of said TOWNSEND ADDITION; thence South 0°00'40" East, 120.31 feet along the East line of said Lot 12 to its southeast corner; thence South 0°20'40" East, 60.26 feet to the northeast corner of Lot 2 of SPRING AVENUE ADDITION, Rolla, Missouri; thence North 88°07'10" East, 60.02 feet to the northwest corner of Lot 6, Block 5 of the aforesaid TOWNSEND ADDITION; thence continuing North 88°07'10" East, 70.77 feet, and, North 88°15'50" East, 124.63 feet, all along the North line of said Block 5 to the northeast corner of Lot 4, Block 5 of said TOWNSEND ADDITION; thence North 0°32'10" West, 59.71 feet to the southeast corner of Lot 9 of the aforesaid Block 2 of TOWNSEND ADDITION; thence South 88°18'00" West, 65.00 feet, and, South 88°23'20" West, 64.79 feet, and, South 87°29'10" West, 65.06 feet, all along the South line of said Block 2 to the southwest corner Lot 7, Block 2 of said TOWNSEND ADDITION; thence North 0°08'20" East,121.30 feet along the West line of said Lot 7 to its northwest corner; thence North 88°17'40" East, 65.10 feet, and, North 88°20'40" East, 65.24 feet, and, North 88°18'50" East, 64.64 feet, all along the North lines of Lots 7, 8 and 9, Block 2 of said TOWNSEND ADDITION to the northeast corner of said Lot 9; thence North 0°18'40" East, 12.00 feet to the point of beginning.

PUBLIC NOTICE



SUBDIVISION APPLICATION

Contact Information:

Property Owner:

Missouri S&T

Name(s) <u>120</u> GSB, 901 Facilities Ave. Mailing Address Rolla, MO, 65409

City, State, Zip 573-341-4888

Phone

bradleyclay@mst.edu

Agent/Applicant (If Different Than Property Owner):

ΝI	-	m	0
N	a	111	e

Mailing Address

City, State, Zip

Phone

Email

Property/Request Information:

 Request:
 Sketch Plat

 ______ Major Subdivision

 ______ Minor Subdivision

 ______ Replat

 ______ Subdivision Variance

 ______ Vacation of ROW/easement

13th St. and Spring Lane Property Address/Location

ROW

Property Zoning

N/A

Number of existing and new lots proposed

N/A

JPDATED 8/1/20

N/A

Name of Subdivision

APPLICATION CHECKLIST:

Þ	x	Completed Application Form	6	
pplican		Agent Letter (If Applicable)	NA	es
ant c		Filing Fee - \$300 (Major Subdivision); \$100 (Minor Subdivision/Replat); \$350 (Subdivision Variance) + Recording Fee (\$44 or \$69)	NIA	Verifi
Checks		Improvement Plans (Final Plats only; 1 paper copy and pdf version)	NIA	taff
	x	Plat (5 paper copies and pdf version) or Vacation Exhibit	Ø	City S
Boxes		Letter of Request (Subdivision Variance only)	NA	0
ŝ	1. 2.			
		OFFICE USE ONLY:		

Case No:VAC 33.01DRC Meeting Date:6.7.99PC Hearing Date:6.14.33Submission Date:6.10.33Advertise By:5.19.33CC Hearing Date:6.30.33/7.5.33

INFORMATION:

(Optional) Sketch Plats must include the following information (Section 42-32.1):

1. Proposed subdivision name, contact information for property owner, north arrow, scale, date.

- 2. Location map, general dimensions of property lines, existing easements, ROW's, buildings, cemeteries, watercourses, flood areas, contours, ect.
- 3. Name, location, dimensions of existing streets; name, width, classification or proposed streets and alleys.
- 4. Existing utilities and stormwater management facilities on and adjacent to property.
- 5. Location, dimensions, and configuration of proposed lots.
- 6. Location and general layout of proposed water and sewer lines.

Preliminary Plats must include the following information (Section 42-32.2):

1. Legal description and boundary line.

- 2. Name and location of adjoining existing subdivisions, streets, ROW widths, alleys, property lines, ect.
- 3. Proposed streets with width, centerline, grade, length; dimensions of easements and alleys, ect.
- 4. Existing property lines, buildings, and utilities.
- 5. Arrangement, location, dimensions of proposed lots with area, line bearings, angles, and setbacks.
- 6. Location, dimensions, and area of land to be dedicated or reserved for common ownership.
- 7. Contour lines, water courses, ravines, culverts, bridges, ponds, ect.
- 8. Proposed sewer lines, storm sewer lines, drainage facilities, bridges, ect. and easements

Final Plats must include the following information (Section 42-32.3):

- 1. Items shown on Preliminary Plat except contours, land features, street grades, and utilities.
- 2. Plat restrictions and restrictive covenants regarding building permits.
- 3. Dedication deeding for easements, streets, alleys, parkland, ect.
- 4. Access limitation and improvement acceptance notes.
- 5. Planning and Zoning Commission and City Council approval.
- 6. City and County tax release.

7. Surveyors and Recorders Certificate.

Note: A Major Subdivision must include a Preliminary Plat. A Major Subdivision is a subdivision which creates (5) or more lots and/or requires the extension of streets.

Vacations of rights-of-way or easements must include a Vacation Exhibit which shows property lines, buildings, utilities or public infrastructure within 30 feet of the area to be vacated. Property lines and building locations must be based on a survey. Utility locations may be from field observations, GIS, utility companies, and/or field markings.

Acknowledgement and Authorization:

The owner(s) understand and agree that the application will be placed on hold until a complete application and all required items on the checklist are received. The owner(s) understand and agree to permitting employees of the City of Rolla to enter the subject property for purposes of posting a yard sign(s), retrieving the yard sign(s), taking photographs of the property/building(s), and investigating the property for pertinent information related to the request. Should ownership of the property change after the application is submitted, authorization is required from the new owner to continue with the review of the request, or the request will be withdrawn from consideration. The undersigned understands that refunds may be provided if the request is withdrawn prior to the Planning Commission hearing, less any costs already incurred.

Property Owner(s):

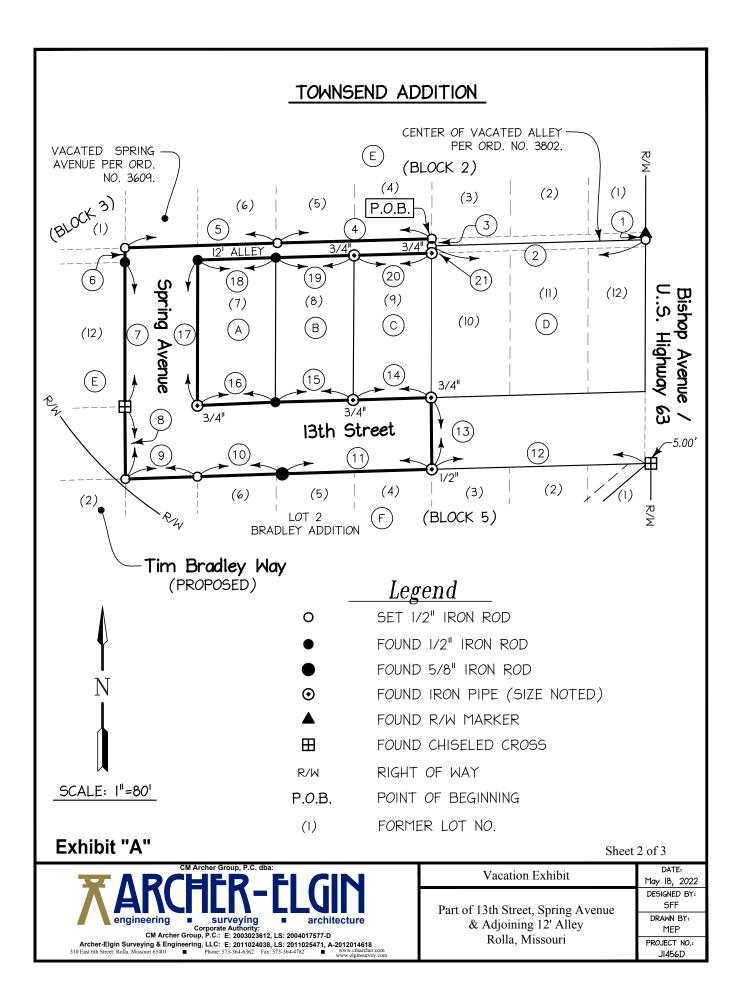
Applicant/Agent (If Different From Owner)

DocuSigned by: Korin Hogg	Kevin Hogg			
-F72D7F45D8184EA Sign	Print	Sign	Print	
Sign	Print	Sign	Print	



VACATION DESCRIPTION

A fractional part of Spring Avenue, and, a fractional part of 13th Street in TOWNSEND ADDITION. Rolla, Missouri, AND, a fractional part of a 12.0 foot wide alley in Block 2 of TOWNSEND ADDITION, Rolla, Missouri more particularly described as follows: Beginning at the Southeast Corner of Lot 4, Block 2 of said TOWNSEND ADDITION; thence South 88°24'00" West, 128.64 feet, and, South 88°10'30" West, 127.03 feet, all along the South lines of Lots 4, 5 and, Block 2 of said TOWNSEND ADDITION and along the South line of Vacation Ordinance No. 3609 for part of Spring Avenue to the southeast corner of Lot 1, Block 3 of said TOWNSEND ADDITION; thence South 0°26'20" West, 12.00 feet to the northeast corner of Lot 12, Block 3 of said TOWNSEND ADDITION; thence South 0°00'40" East, 120.31 feet along the East line of said Lot 12 to its southeast corner; thence South 0°20'40" East, 60.26 feet to the northeast corner of Lot 2 of SPRING AVENUE ADDITION, Rolla, Missouri; thence North 88°07'10" East, 60.02 feet to the northwest corner of Lot 6, Block 5 of the aforesaid TOWNSEND ADDITION; thence continuing North 88°07'10" East, 70.77 feet, and, North 88°15'50" East, 124.63 feet, all along the North line of said Block 5 to the northeast corner of Lot 4, Block 5 of said TOWNSEND ADDITION: thence North 0°32'10" West, 59.71 feet to the southeast corner of Lot 9 of the aforesaid Block 2 of TOWNSEND ADDITION; thence South 88°18'00" West, 65.00 feet, and, South 88°23'20" West, 64.79 feet, and, South 87°29'10" West, 65.06 feet, all along the South line of said Block 2 to the southwest corner Lot 7, Block 2 of said TOWNSEND ADDITION; thence North 0°08'20" East, 121.30 feet along the West line of said Lot 7 to its northwest corner; thence North 88°17'40" East, 65.10 feet, and, North 88°20'40" East, 65.24 feet, and, North 88°18'50" East, 64.64 feet, all along the North lines of Lots 7, 8 and 9, Block 2 of said TOWNSEND ADDITION to the northeast corner of said Lot 9; thence North 0°18'40" East, 12.00 feet to the point of beginning.



		COURCEC			
	No. Be	COURSES	Distance		
	1 S0° 2 S88' 3 N0° 4 S88' 5 S88' 6 S0° 7 S0° 8 S0° 9 N88 10 N88 11 N88 12 N88 13 N0° 14 S88' 15 S88' 16 S87' 17 N0° 18 N88 19 N88	10'30"W 20'10"W 18'40"E 24'00"W 26'20"W 00'40"E 20'40"E 20'40"E *07'10"E *07'10"E *07'10"E *15'50"E *26'40"E 32'10"W 18'00"W 223'20"W *23'20"W *23'20"W *23'20"E *17'40"E *20'40"E *18'50"E 18'40"E	4.76' 178.25' 6.00' 128.64' 127.03' 12.00' 120.31' 60.26' 60.02' 70.77' 124.63' 177.62' 59.71' 65.00' 64.79' 65.06' 121.30' 65.10' 65.24' 64.64' 6.00'		
(A) (B)	N/F THE CURATORS (THE UNIVERS) <u>OF MISSOUR</u> 2015-0905 N/F THE CURATORS (THE UNIVERS) <u>OF MISSOUR</u> 2015-0906	TY <u>RI</u> DF TY	5 N/F THE CURATO THE UNIVERS <u>OF MISSOUR</u> 2010-2557 2010-2558 2014-2398 2014-5729	ITY	
© D	N/F RYCE <u>TRUST</u> 2017-1520 <u>N/F CREMEF</u> 363/210 1993-5802	2	F N/F CITY <u>OF ROLLA</u> 2020-2420 2020-2487 2020-4130 2020-4129 2021-2723		
Exhibit "A"	cher Group, P.C. dba:				3 of 3 DATE:
CM Archer Group Archer-Eigin Surveying & Engineering 310 East 6th Street; Rolla, Missouri 65401	IERR-EL surveying: orporate Authority: p.C.: E: 2003023612, LS: 20040 J.LC: E: 2011024038, LS: 20110 Phone: 573-364-6362 Par: 573-364-4782	25471, A-2012014618			May 18, 2022 DESIGNED BY: SFF DRAWN BY: MEP PROJECT NO.: JI456D



Meeting Date:	June 14, 2022

Subject: Vacation of the remainder of State Street north of 11th Street

Background:The applicant seeks to vacate the remainder of State Street north of 11th Street. The
university owns all of the property adjacent to the street to be vacated. The university
has previously vacated the remainder of State Street. The request is needed to allow for
construction of a parking garage and main entryway from Tim Bradley Way.

Application and Notice:

Applicant/Owner -	Curators of the University of Missouri
Public Notice -	Letters mailed to impacted property owners; Legal ad in the Phelps County Focus;
	https://www.rollacity.org/agenda.shtml
City Council Date -	June 20, 2022

Property Details:

Land area - Approximately 26,600 sq. ft. to be vacated

Public Facilities/Improvements:

Streets - Utilities -	State Street is a local street. Various utilities are located in the right-of-way, however, all are planned to be removed or become private service lines.
Comprehensive Plan:	The Comprehensive Plan does not provide guidance on street vacations. The university Campus Master Plan does indicate the need to remove State Street as a public street.
Discussion:	State Street will not be needed for access or circulation once the new entry to the university is completed. The entry project and parking garage require that State Street be removed. A sidewalk and fire/emergency access will be provided as a part of the project. The university intends to relocate and assume ownership of some utilities that only serve their property.

Findings:

- 1. Utilities are located in the area requested to be vacated; however, no utility easement would be retained to allow for the utilities to be removed or to become private service lines.
- 2. No objections to the request were received by any utility companies.
- 3. State Street will no longer be needed for access and circulation once the university entryway project is completed, however, access for fire/emergency will be retained in the final design.

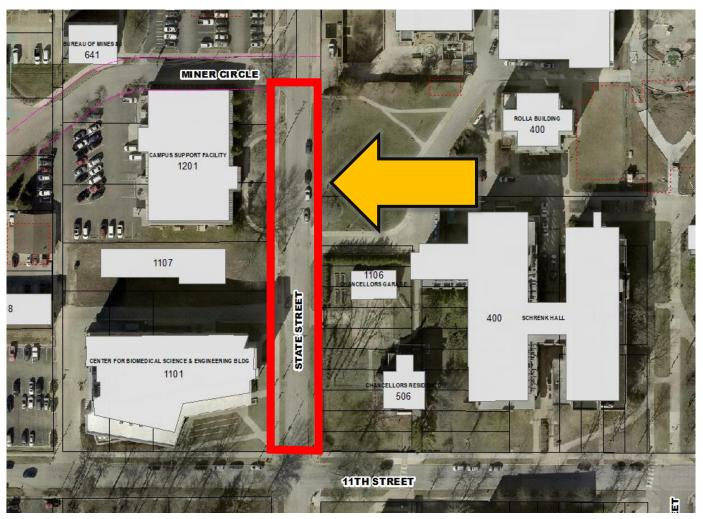
Alternatives:

- 1. Recommend the City Council approve the request to vacate State Street north of 11th Street and retain the area as a utility easement.
- 2. Find that request is not appropriate recommend that the City Council deny the request.
- 3. Find that additional information and discussion is needed prior to making a recommendation and table the request to a certain date.

Prepared by:	Tom Coots, City Planner
Attachments:	Application, Public Notice, Exhibit



PUBLIC NOTICE





Project Information:

Case No: VAC22-02 Location: Adjacent to 1101 – 1201 N State Street Applicant: Curators of University of Missouri Request: Vacation of the remainder of State Street north of 11th Street **Public Hearings:**

Planning Commission June 14, 2022 5:30 PM City Hall: 1st Floor

City Council June 20, 2022 6:30 PM City Hall: 1st Floor



For More Information Contact:

Tom Coots, City Planner tcoots@rollacity.org

> (573) 426-6974 901 North Elm Street City Hall: 2nd Floor 8:00 – 5:00 P.M. Monday - Friday

What is a Vacation?

A vacation is an application to vacate (or remove) all or a portion of a right-of-way adjacent to a property or an easement on a property. The right-of-way or easement must be found to no longer serve any current or future purpose.

What is a Right-of-Way?

In the context of a vacation application, a right-of-way refers to the area which has been dedicated to the City – usually for a public street. An easement is a portion of land that has granted the City the right to use a private property for some public purpose – usually for utilities, drainage, or access.

How Will This Impact My Property?

Each case is different. Adjacent properties are more likely to be impacted. Please contact the Community Development Office at (573) 426-6974 if you have any questions.

What If I Have Concerns About the Proposal?

If you have any concerns or comments, please try to attend the meeting to learn details about the project. You will be given an opportunity to ask questions or make comments regarding the case.

What If I Cannot Attend the Meeting?

Please try to attend the meeting if you have any questions or concerns. However, if you are unable to attend the meeting, you may provide written comments by letter or email. These comments will be presented to the Board.

What If I Have More Questions?

Please contact the Community Development Office if you have any additional questions.

LEGAL DESCRIPTION

A fractional part of State Street lying east of LADD'S ADDITION, Rolla, Missouri; west of E.W. BISHOP'S SECOND ADDITION, Rolla, Missouri; and, north of 11th Street, being more particularly described as follows: Beginning at the Southeast Corner of Lot 1 of said LADD'S ADDITION: thence north along the East line of said LADD'S ADDITION to the South line of a vacated portion of State Street as described in City of Rolla Ordinance No. 3585; thence East along said South line of vacated State Street to the West line of Block 76 of the aforesaid E.W. BISHOP'S SECOND ADDITION; thence south along the West line of Block 76 and along the West line of Block 84 of said E.W. **BISHOP'S SECOND** ADDITION to the southwest corner of Block 84; thence west to the point of beginning.

PUBLIC NOTICE



SUBDIVISION APPLICATION

Contact Information:	Property/Request Information:		
Property Owner: Missouri S&T			
Name(s) 120 GSB, 901 Facilities Ave.	Request: Sketch Plat Major Subdivi		
Mailing Address Rolla, MO, 65409	Minor Subdivi Replat		
City, State, Zip 573-341-4888	Subdivision Va		
Phone bradleyclay@mst.edu	Vacation of R0		
Email	State St., 11th to Min		
Agent/Applicant (If Different Than Property Owner):	Property Address/Location		
Name	ROW		
	Property Zoning		
Mailing Address	N/A N/A		
City, State, Zip	Number of existing and new lots prop		

Phone

Email

Sketch Plat Request: Major Subdivision **Minor Subdivision** Replat Subdivision Variance Х Vacation of ROW/easement State St., 11th to Miner Cir. Property Address/Location ROW **Property Zoning** N/A N/A

Number of existing and new lots proposed

N/A

Name of Subdivision

APPLICATION CHECKLIST:

Þ	x	Completed Application Form	8		
Applican		Agent Letter (If Applicable)	NIA S		
tch		Filing Fee - \$300 (Major Subdivision); \$100 (Minor Subdivision/Replat); \$350 (Subdivision Variance) + Recording Fee (\$44 or \$69) Improvement Plans (Final Plats only; 1 paper copy and pdf version)			
lecks B	X	Plat (5 paper copies and pdf version) or Vacation Exhibit	Sity Sta		
Boxes		Letter of Request (Subdivision Variance only)	MA		
OFFICE USE ONLY:					

PC Hearing Date: 6.14,33 PDATED 8/1/201 Case No: VAC 22-02 DRC Meeting Date: L.7.33 CC Hearing Date: 6.30.33/ 5.19.22 Submission Date: 6.(0.) Advertise By:

INFORMATION:

(Optional) Sketch Plats must include the following information (Section 42-32.1):

- 1. Proposed subdivision name, contact information for property owner, north arrow, scale, date.
- 2. Location map, general dimensions of property lines, existing easements, ROW's, buildings, cemeteries, watercourses, flood areas, contours, ect.
- 3. Name, location, dimensions of existing streets; name, width, classification or proposed streets and alleys.
- 4. Existing utilities and stormwater management facilities on and adjacent to property.
- 5. Location, dimensions, and configuration of proposed lots.

Location and general layout of proposed water and sewer lines.

Preliminary Plats must include the following information (Section 42-32.2):

1. Legal description and boundary line.

- 2. Name and location of adjoining existing subdivisions, streets, ROW widths, alleys, property lines, ect.
- 3. Proposed streets with width, centerline, grade, length; dimensions of easements and alleys, ect.
- 4. Existing property lines, buildings, and utilities.
- 5. Arrangement, location, dimensions of proposed lots with area, line bearings, angles, and setbacks.
- 6. Location, dimensions, and area of land to be dedicated or reserved for common ownership.
- 7. Contour lines, water courses, ravines, culverts, bridges, ponds, ect.

8. Proposed sewer lines, storm sewer lines, drainage facilities, bridges, ect. and easements

Final Plats must include the following information (Section 42-32.3):

- 1. Items shown on Preliminary Plat except contours, land features, street grades, and utilities.
- 2. Plat restrictions and restrictive covenants regarding building permits.
- 3. Dedication deeding for easements, streets, alleys, parkland, ect.
- 4. Access limitation and improvement acceptance notes.
- 5. Planning and Zoning Commission and City Council approval.
- 6. City and County tax release.

7. Surveyors and Recorders Certificate.

Note: A Major Subdivision must include a Preliminary Plat. A Major Subdivision is a subdivision which creates (5) or more lots and/or requires the extension of streets.

Vacations of rights-of-way or easements must include a Vacation Exhibit which shows property lines, buildings, utilities or public infrastructure within 30 feet of the area to be vacated. Property lines and building locations must be based on a survey. Utility locations may be from field observations, GIS, utility companies, and/or field markings.


Acknowledgement and Authorization:

The owner(s) understand and agree that the application will be placed on hold until a complete application and all required items on the checklist are received. The owner(s) understand and agree to permitting employees of the City of Rolla to enter the subject property for purposes of posting a yard sign(s), retrieving the yard sign(s), taking photographs of the property/building(s), and investigating the property for pertinent information related to the request. Should ownership of the property change after the application is submitted, authorization is required from the new owner to continue with the review of the request, or the request will be withdrawn from consideration. The undersigned understands that refunds may be provided if the request is withdrawn prior to the Planning Commission hearing, less any costs already incurred.

Property Owner(s):		Applicant/Agent (If Different From Owner)		
Kerin Hogg	Kevin Hogg			
	Print	Sign	Print	
Sign	Print	Sign	Print	



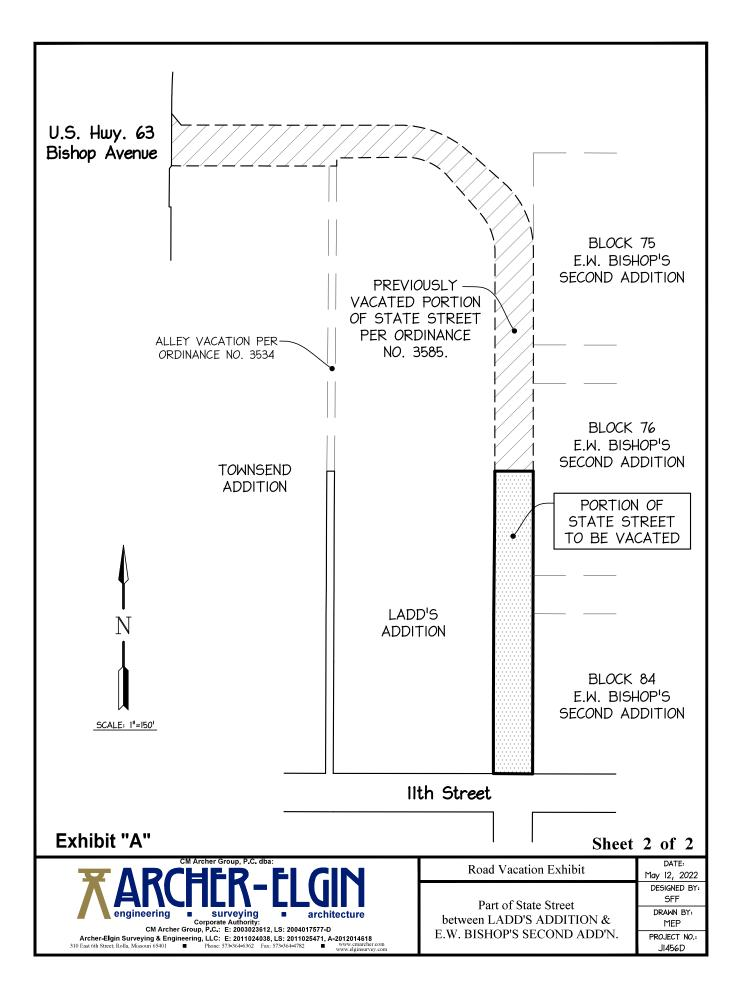
310 East 6th Street, Rolla, Missouri 65401 Phone: 573-364-6362 Fax: 573-364-4782 email: archer-elgin@cmarcher.com Corporate Authority: LS 2011025471



VACATION DESCRIPTION

A fractional part of State Street lying east of LADD'S ADDITION, Rolla, Missouri; west of E.W. BISHOP'S SECOND ADDITION, Rolla, Missouri; and, north of 11th Street, being more particularly described as follows: Beginning at the Southeast Corner of Lot 1 of said LADD'S ADDITION; thence north along the East line of said LADD'S ADDITION to the South line of a vacated portion of State Street as described in City of Rolla Ordinance No. 3585; thence East along said South line of vacated State Street to the West line of Block 76 of the aforesaid E.W. BISHOP'S SECOND ADDITION; thence south along the West line of Block 76 and along the West line of Block 84 of said E.W. BISHOP'S SECOND ADDITION to the southwest corner of Block 84; thence west to the point of beginning.

- EXHIBIT A – Sheet 1 of 2





Meeting Date: June 14, 2022

Subject:Text Amendment: Sections 42.141, Definition; 42.177, R-3 Multi-family district; 42.189,
General Retail districts; 42.192, Highway Commercial districts; 42.194, Center-City
districts; 42.196, Light Manufacturing districts; 42.223, Reserved; 42.224, Residential
Group Homes; 42.225 and 42.226, Reserved pertaining to Homeless Shelters and related
uses.

Background:The current zoning ordinance does not contemplate homeless shelters or related uses.
Rolla does currently have a few organizations what may be considered to be a homeless
shelter or a related use. Lacking clear direction on how to regulate the use, staff had
difficulty with how to approach the uses.

The text amendment should bring clarity to how to regulate these uses. The text amendment defines the uses, permits the uses in certain zoning district by-right or with approval of a conditional use permit, and imposes some requirements for how the uses operate.

The need for regulations is related to the general increase in homelessness issues in Rolla. While the changes have been brought on by the recent desire for the Rolla Mission to relocate and/or increase their services, review should consider that other organizations may seek to provide such services.

Application and Notice:

Applicant - Public Notice - City Council Date -	City of Rolla Legal ad in the Phelps County Focus; <u>https://www.rollacity.org/agenda.shtml</u> (unless decision is continued to the next meeting) June 20, 2022
Discussion:	Homelessness is an issue that impacts every city and town. Larger cities attract more people and they may be more visible to the public. Larger cities attract more people in general – homeless or not – for the access to services and jobs. Smaller towns and rural areas also have homelessness. Rolla is a regional hub, with access to jobs and services including social services and medical services.
	The last census of the homeless population found that there are currently more than 500,000 homeless people in the United States. About 6,500 were located in Missouri.

500,000 homeless people in the United States. About 6,500 were located in Missour Homeless populations across the country are increasing in recent years. There are roughly 44 homeless people in Phelps County, as of January, 2021. Currently, there are a few providers of assistance for homeless persons in Phelps County. The Rolla Mission provides many services and some accommodation on-site or by paying for hotel rooms. The Russell House provides shelter for victims of domestic abuse. A few area churches also provide food pantry services and occasional meal services.

Churches provide homelessness assistance in many communities. By law (RLUIPA), churches cannot be prohibited from conducting services which are a part of their faith and religion. It is possible to regulate – like building codes and some requirements – but it is not legal to prohibit or unduly restrict religious practices.

Unless allowed by state law, no city is allowed to prohibit directly or indirectly any use from operating anywhere within a city. For example, Rolla does expressly prohibit gambling establishments, which are already illegal under state statutes. Rolla cannot prohibit homeless shelters from operating anywhere within the city limits. Rolla can restrict where they operate, within reason. Rolla can provide for restrictions and requirements for land uses, within reason to mitigate impacts. Rolla cannot create restrictions such that it is essentially impossible to operate in the city limits.

The proposed text amendment appears to provide for appropriate locations and restrictions for homeless shelters and related uses and meet the requirements of state and Federal law. Discussions can lead to a need to make some alterations, as long as any requirements are not overly restrictive.

Findings:

- 1. The proposed text amendment will regulate homeless shelters and related uses, which are not currently regulated in the zoning codes.
- 2. The text amendment provides for restrictions and requirements which are intended to mitigate impacts to the surrounding areas and the city as a whole.
- 3. The homeless population has been demonstrated to cause issues with property damage, arson, public disturbances, drug use, theft, and assaults however, not all homeless people commit these acts and not all are related to the providers of assistance for homeless persons.

Alternatives:

- 1. Find the text amendment is needed and recommend the City Council approve the text amendment as presented or with modifications.
- 2. Find that the proposed text amendment is not needed and recommend that the City Council take no action.
- 3. Find that additional information and discussion is needed prior to making a recommendation and table the request to a certain date.

Prepared by:	Tom Coots, City Planner				
Attachments:	Proposed Text Amendment				

Proposed Homeless Shelter Zoning Code Amendments

(Note: underlined text is proposed new language; struck text is to be removed)

Sec. 42-141. Definitions.

Words found in the text or tables of this Article shall be interpreted in accordance with the provisions set forth in this Section. Where words have not been defined, the standard dictionary definition shall prevail. The following terms are hereby defined:

Emergency Shelter: A facility, building, or property where temporary housing services are provided to person impacted by an emergency or a natural disaster or for victims of domestic violence and unrelated by family to the provider, at no cost or at a charge that is less than the full cost of providing the services, whether or not other related services are provided at the location.

Overnight Shelter: A facility, building, or property where year-round overnight housing services are provided temporarily (not to exceed 180 consecutive days) to persons impacted by temporary or chronic homelessness and unrelated by family to the provider, at no cost or at a charge that is less than the full cost of providing the services, whether or not other related services are provided at the location. Such use shall not include any of the following:

- (a) <u>Residential group homes;</u>
- (b) <u>Temporary lodging for families of patients, or patients themselves, of state-licensed health</u> <u>facilities within Phelps County;</u>
- (c) <u>University or educational institution residence halls;</u>
- (d) Fraternity or sorority houses;
- (e) State and city licensed nursing homes and day care centers;
- (f) Foster homes licensed under Chapter 210, RSMo;
- (g) <u>Hospitals, mental institutions, residential care facility or institution that is licensed by the</u> <u>State of Missouri under Chapters 197, 198, and 630, RSMo.;</u>
- (h) <u>Emergency shelters related to relocation and are available during or after a fire or natural disaster for a limited duration;</u>
- (i) Facilities for victims of domestic violence
- (j) Food pantries and distribution

<u>Transitional housing: A multi-family residential use intended to provide transitional temporary housing</u> for persons who have been impacted by homelessness, incarceration, or rehabilitation, generally for longer than 30 days and up to six months at any one time for individual residents, intended to enable individuals to transition into permanent housing, and is not classified as a group home.

Soup kitchen: An establishment where meals are provided to a person or persons unrelated by family to the provider at no cost or at a charge that is less than the full cost of providing same and that the provision of such meals is the principal service of the establishment, whether or not additional services are provided. A soup kitchen use may also include temporary overnight housing services are provided to persons impacted by temporary or chronic homelessness and unrelated by family to the provider during times of extreme weather conditions (i.e. overnight freezing conditions, extreme heat, thunderstorm or tornado warnings or watches).

	Proposed Zoning District							
	R-3, Multi-	C-O, Commercial	C-1, Neighborhood	C-2 General	C-3, Highway	C-C Center	M-1, Light	M-2, Heavy
	family	Office	Commercial	Retail	Commercial	City	Mfg	Mfg
Emergency Shelter	Р	Р	Р	Р	Р	Р	Р	Р
Overnight Shelter	Х	Х	Х	С	Р	С	Р	Р
Transitional Housing	С	Х	Х	Х	Х	С	Х	Х
Soup Kitchen	Х	Х	Х	С	Р	Р	Х	Х
P - Permitted by-right		C - Conditional Use		X - Not Permitted				

DIVISION 5. "R-3" MULTI-FAMILY DISTRICT

Sec. 42-177. Purpose of the Multi-family District.

The R-3 Multi Family District is intended to support apartment type development at a maximum density of twenty six (26) dwelling units per acre. Developments of this intensity should be established adjacent to and with vehicular access from collector or higher classified streets. Traffic circulation should be designed to minimize the impact on adjoining residential neighborhoods.

Sec. 42-177.1. Uses Permitted.

- 1. Uses and conditional uses permitted in any of the foregoing R-1 or R-2 Districts.
- 2. Boarding, rooming, and lodging houses.
- 3. Child care centers.
- 4. Multi-Family dwellings and apartment houses, including efficiency apartments.
- 5. Private parking areas.
- 6. Private clubs, lodges, fraternities, sororities, and dormitories.
- 7. Private schools and academies.
- 8. Trailers and mobile homes located in the R-3 Multi-Family District at the date this Article is enacted shall not be considered as non-conforming uses.
- 9. Emergency Shelters

Sec. 42-177.2. Conditional Uses.

In accordance with Division 16 of this Article and with the issuance of a Conditional Use Permit, the following uses are permitted in the R-3 zoning district.

1. Transitional Housing

Sec. <u>42-177.3</u> 42-177.2 Area Requirements.

Minimum size of lot:

• Area: 7,500 square feet plus 1,500 square feet for each dwelling unit in excess of two (2) dwelling units.

Maximum Number of Bedrooms Permitted: 8 Bedrooms per unit.

Maximum number of occupants per dwelling unit: Eight (8), except for incorporated fraternities, sororities, and clubs, and emergency shelters.

Lot frontage: 75 feet at front lot line.

Width: 75 feet at building line.

Maximum percentage of lot that may be occupied by buildings:

• All buildings: 40 percent.

Minimum open space per lot:

- Not less than twenty five (25) percent of the total lot area shall be devoted to open space including required yards and buffer yards. Open space shall not include areas covered by buildings, structures, parking areas, driveways, side walk, patio, accessory structures and internal streets. Open space shall contain living ground cover such as grass, plants, shrubs or trees. Decorative landscaping materials, such as rock, bark, and mulch are also permitted.
- No open space shall be required on a lot if existing buildings and structures are replaced with new buildings and structures using the same floor area, provided a building permit for replacement is applied for within one (1) year after the existing buildings are removed. In addition, no open space is required if an existing use expands operations or is established in existing floor area that previously was unfinished or not otherwise available for occupancy.

Maximum height of buildings:

• Four stories and sixty-four feet.

Minimum setback dimensions:

- Front yard: 25 feet from the front lot line.
- Each side yard: 5 feet measured from side lot line.
- Rear yard: 10 feet from the rear property line.

Sec. <u>42-177.4</u> <u>42-177.3</u> Separation and Access to Buildings.

All new development on parcels zoned R-3 Multi-Family District shall provide a minimum distance between all residential buildings of twelve (12) feet. All required driveways and parking areas shall be provided with a permanent dust-free paved surface and shall be constructed with curbs and gutters. Driveways shall be a minimum of sixteen (16) feet in width and no parking shall be allowed in the driveways. Driveways and buildings shall be located on the parcel in such a manner as to provide safe and convenient access for solid waste pick-up and emergency vehicles.

Sec. <u>42-177.5</u> 42-177.4 Buffer-Yard Requirements.

Whenever any development in an R-3 Multi-Family District is located adjacent to an R-1 Single Family District, a buffer-yard shall be provided in accordance with Section 42-230.6 and meeting the width and landscaping standards for a "Buffer-Yard A".

Sec. <u>42-177.6</u> <u>42-177.5</u> Site Plan Required.

All rezoning requests for R-3 Multi-Family District zoning for parcels one (1) acre in size or greater shall be accompanied by a site plan prepared in accordance with Sec. 42-234.1 (b) of the Planning and Zoning Code.

DIVISION 9. "C-2" GENERAL RETAIL DISTRICT

Sec. 42-189. Purpose of the General Retail District.

This District is intended for uses that provide community-wide personal and business services, shopping centers and specialty shops which depend upon high visibility, generate high traffic volumes or cater to the traveling public. The District is also intended for on-site production of hand crafted items in conjunction with retail sales. No un-screened outside display of merchandise is permitted, except where indicated. Commercial uses permitted in this District are generally required to conduct business activities indoors. The need for community-wide accessibility dictates that this district be located along or at the intersection of two or more arterial or higher classification streets.

Sec. 42-189.1. Uses Permitted.

(1) Any use or conditional uses permitted in the foregoing C-I District, including existing single-family and two-family residential uses.

- (2) Any conditional use permitted in the R-R District.
- (3) Athletic clubs.
- (4) Auto repair, body and paint shops, radiator repair.
- (5) Auto laundries or car/truck wash establishments.

(6) Automobile sales and service, including tire sales, and rental of new or used vehicles (outside display permitted).

- (7) Automobile service stations or garages, including sales of petroleum products.
- (8) Automobile parts and accessory stores, including installation and repair.
- (9) Boat and marine sales and service.
- (10) Bowling alleys.
- (11) Cold storage and self or mini-storage facilities.
- (12) Drive-in, pick-up, and drive-through restaurants.
- (13) Funeral homes, excluding crematoriums.
- (14) Furniture and/or appliance stores (new and used), sales and service, including rentals.

(15) Heating and air-conditioning sales and service, including customized sheet metal fabrication as an accessory activity.

- (16) Hotels and motels, and hotel apartments.
- (17) Medical equipment and supplies sales and rental.
- (18) Medical Marijuana Dispensary Facility.
- (19) Miniature golf courses and driving ranges.
- (20) Monument sales, retail dealers (outside display permitted).
- (21) Parking garages, commercial.
- (22) Pest control services.
- (23) Pet shops, animal hospitals, clinics and kennels.
- (24) Plumbing shops.
- (25) Printing, publishing, book binding, and photo-processing, including drive-through facilities.
- (26) Produce market, retail (outside display permitted).
- (27) Radio-TV. repair shops.
- (28) Recreation vehicle or mobile home sales or service (outside storage permitted).
- (29) Restaurant, on-site sales and consumption of alcoholic beverages permitted.

(30) Retail stores and other shops for custom work or making of articles to be sold at retail on the premises.

(31) Retail establishments which provide supplies and/or services primarily to commercial and industrial customers, such as janitorial services, packaging and shipping service, locksmith services, lithographing and engraving, and blueprinting businesses.

- (32) Recording studios.
- (33) Second hand goods store and pawn shops.
- (34) Second hand or used car sales yard, not including wrecking and repairing (outside display permitted).
- (35) Skating rinks, swimming pools, gymnasiums, commercial.
- (36) Sporting goods sales.
- (37) Store and restaurant fixture sales.
- (38) Taxi and limousine transportation services.
- (39) Reserved. (Ord. 4470, §2)
- (40) Theaters, motion picture and performing arts.
- (41) Tobacco product sales.
- (42) Water, bottled, sales.
- (43) Video game arcades.
- (44) Seasonal businesses; such as fireworks stands, Christmas tree lots, snow cone vendors, and similar outlets that are temporary uses.

Sec. 42-189.2. Conditional uses that may be permitted by the Planning and Zoning Commission and the City Council in accordance with Section 42-234.

- (1) Bars, cocktail lounges, and night clubs (including dance halls).
- (2) Billiard or pool halls.
- (3) Convenience stores, with or without gas pumps.
- (4) Package liquor stores.
- (5) Cabinet or carpentry shop.
- (6) Advertising services (sign shop).
- (7) Laboratories, offices and other facilities.
- (8) Medical Marijuana Testing Facility.
- (9) Overnight Shelters.
- (10) Soup Kitchens.

DIVISION 10. "C-3" HIGHWAY COMMERCIAL DISTRICT

Sec. 42-192. Purpose of the Highway Commercial District.

This District is intended for business uses which provide essential commercial services and support activities of community and regional significance that require high visibility and may have higher environmental impacts in terms of noise, dust, glare, etc. which may make them incompatible with office or some retail uses. This District is also intended for businesses that combine wholesale, retail, and light manufacturing (assembly) functions on site. Merchandise may be displayed outside without screening. This District is also intended to function as a transition between industrial development and strictly commercial development.

Sec. 42-192.1. Uses Permitted.

- 1. Any use or conditional uses permitted in any of the foregoing C 1 or C 2 Districts.
- 2. Agriculture implements sales and service, agri businesses.
- Sexually oriented businesses, as defined in Chapter 29 of the Rolla City Code, provided such uses are prohibited within the area circumscribed by a circle which has a radius of seven hundred fifty (750) feet, as measured by a straight line drawn from the lot line of any proposed sexually oriented business, to any residential zoning district, school, park, or church.
- 4. Auction sales, flea markets and swap meets, permanent location; livestock sales not permitted
- 5. Archery and firearms ranges, commercial.
- 6. Battery shops, sales and service.
- 7. Builder's supply and lumber yards.
- 8. Bus stations.
- 9. Bottling plants.
- 10. Carpet cleaning.
- 11. Contractor's equipment, sales and service
- 12. Commercial laundry, dry cleaning, linen and towel or diaper supply service
- 13. Crematoriums
- 14. Dairy supply dealers
- 15. Dry ice storage.
- 16. Engine and transmission repair and rebuilding.
- 17. Electrical equipment repairs, sales and parts distribution.
- 18. Feed stores, no manufacturing or grinding or mixing of feed.
- 19. Frozen food lockers.
- 20. Glass and mirror sales.
- 21. Landscape company, sales and service.
- 22. Magazine and newspaper, printing and distribution agency.
- 23. Road machinery, heavy equipment and tools, sales and rental service.
- 24. Storage warehouses and baggage transfers.
- 25. Tire repair and recapping
- 26. Tattoo and/or body piercing parlors, palm reading, and fortune telling establishments.
- 27. Wholesale operations, sales office/warehouse combination.

Sec. 42-192.2. Conditional Uses.

In accordance with Division 16 of this Article and with the issuance of a Conditional Use Permit, the following uses are permitted in the C-3 zoning district.

- 1. Advertising services
- 2. Bus terminals, maintenance shops
- 3. Cabinet or carpentry shops
- 4. Canvas goods shops, tents and awnings, manufacture, sales and rental
- 5. Concrete batching or transit mix plant (temporary use only)
- 6. Irrigation sales and services
- 7. Laboratories, offices and other facilities for research, basic and applied
- 8. Private utilities
- 9. Produce markets, wholesale.
- 10. Medical Marijuana-Infused Products Facility

DIVISION 11. "CC" CENTER CITY DISTRICT

Sec. 42-194. Purpose of the Center City District.

The CC District is intended to be a mixed-use district that accommodates a variety of residential and commercial uses. It is intended to address the unique character of Rolla's traditional Central Business District, an area that developed early in the City's history, generally encompassing both sides of Rolla and Pine Streets between 6th and 12th Streets, and does not display the features of modern suburban development. This district is designed to support the transition that must occur if the CBD is to experience revitalization.

Sec. 42-194.1. Uses Permitted.

(1) Any use or conditional uses permitted in the foregoing GI and C-3 Districts, except trailers or mobile homes<u>and overnight shelters</u>.

(2) Accessory structures and uses, in accordance with Section 42-204.

(3) Accessory residential uses, either to the rear or above the first floor of a building used for permitted business activities.

(4) Medical Marijuana Dispensary Facility.

Sec. 42-192.2. Conditional Uses.

In accordance with Division 16 of this Article and with the issuance of a Conditional Use Permit, the following uses are permitted in the C-C zoning district.

- 1. Overnight Shelters
- 2. Transitional Housing

Sec. <u>42.194.3</u> 42-194.2. Area Requirements.

Minimum size of lot: No minimum

Maximum number of occupants per dwelling unit: Eight (8), except for incorporated fraternities, sororities, and clubs, and overnight shelters.

Lot frontage: No minimum

Width: No minimum.

Maximum percentage of lot that may be occupied by building footprint: 100 percent.

Maximum height of buildings: No maximum

Minimum setback dimensions:

- (a) Front yard: None
- (b) Each side yard: None
- (d) Rear yard: None

Minimum parking requirements: None, except for new construction where sufficient land area exists to allow the provision of adequate parking consistent with the requirements of this Article.

DIVISION 12. "M-1" LIGHT MANUFACTURING DISTRICT

Sec. 42-196. Purpose of the Light Manufacturing District

This District is intended to allow industrial operations and activities that do not create applicable nuisances or hazards. Industrial operations and activities are permitted as long as they do not have an adverse impact on neighboring properties resulting from dust, fumes, noxious odors, glare, vibration, or other atmospheric influence. M-1 light manufacturing activities are generally conducted inside a building, although related outdoor storage and display is permitted.

Sec. 42-196.1 Uses Permitted.

(1) All of the uses listed under Section 42-192.1, except for item "1" ("item 1". Any use or conditional uses permitted in any of the foregoing C 1 or C 2 Districts.)

- (2) Advertising services (sign shop)
- (3) Agri-businesses.
- (4) Asphalt storage.
- (5) Blacksmithing.
- (6) Broom manufacturing.
- (7) Builders supply, hardware and lumberyards.
- (8) Bus terminals, maintenance shops.
- (9) Cabinet or carpentry shops.
- (10) Candle manufacturing.
- (11) Canvas goods shops, tents and awnings, manufacture, sales and rental.
- (12) Carpet cleaning.
- (13) Child care centers.
- (14) Clothing, footwear, and leather goods manufacturing.
- (15) Cold storage plants.
- (16) Concrete batching or transit mix plant (temporary use only).
- (17) Construction materials manufacturing and storage.
- (18) Heavy machinery, including diesel engine, repairs.
- (19) Egg storage, candling or processing plants.
- (20) Electronic component manufacture and assembly.
- (21) Food products processing, storage, and distribution (except uses listed under the M-2 District).
- (22) Freight terminals.
- (23) Furniture packing and crating.
- (24) Hatchery, fish or fowl.
- (25) Ice manufacturing.
- (26) Insulation applicator.
- (27) Irrigation sales and service.
- (28) Laboratories, offices and other facilities for research, basic and applied.
- (29) Live stock sales.
- (30) Lumber mills and storage.
- (31) Machine shops.
- (32 Mattress and bedding manufacturer and renovator.
- (33) Magazine and newspaper printing.

- (34) Monument manufacture.
- (35) Motor freight terminals and depots.
- (36) Oil well equipment service, supply and storage.
- (37) Pharmaceutical manufacture.
- (38) Paper products manufacturing.
- (39) Plastic processing and converting.
- (40) Prefabricated house manufacture.
- (41) Printing, publishing, book binding.
- (42) Private utilities.
- (43) Produce markets, wholesale.
- (44) Sash and door manufacturing.
- (45) Seed storage and warehousing.
- (46) Sheet metal workshops.
- (47) Spray painting.
- (48) Store and restaurant fixture manufacturing.
- (49) Storage of baling or rags.
- (50) Textile manufacturing.
- (51) Welding shops, industrial equipment and supply sales.
- (52) Wholesale operations, sales office/warehouse combination.
- (53) Accessory structures and uses, in accordance with Section 42- 204.
- (54) Medical Marijuana Cultivation Facility; Medical Marijuana-Infused Products Facility.
- (55) Overnight Shelters.

Sec. 42-223. Reserved.

Sec. <u>42-223</u> 42-224. Residential Group Homes - Purpose.

Residential group homes for eight (8) or fewer unrelated mentally or physically handicapped persons that may include up to two (2) house parents or guardians when:

- 1. The structure, building, landscaping, fencing, etc. for the residential group home suits the character of the immediate neighborhood.
- 2. There are no other residential group homes within fifteen hundred (1,500) feet.
- 3. No sign identifying the residential group home exceeds four (4) square feet in area.
- 4. Signs may not be illuminated and must be attached to the residential group home.
- 5. There are no more than two (2) residents per bedroom.

Sec. 42-224 Overnight Shelter Uses.

These Overnight Shelter requirements are intended to help mitigate the impacts of an overnight shelter use. Overnight shelters, in addition to other individuals, may serve individuals who have substance or alcohol use disorders, are in active use of illegal substances, have mental health conditions, or may have been previously incarcerated. Therefore, overnight shelters may have severe impacts to surrounding properties. Such facilities should generally be located such that clients will have access to jobs, counseling, and other resources for assistance. No individual or family shall reside in an overnight shelter for more than 180 consecutive days. A minimum 60 days shall be required between maximum consecutive days. Any Overnight Shelter use must adhere to the following requirements:

- <u>A written operations plan must be submitted and approved by the Chief of Police and</u> <u>Community Development Director. The plan must include the following information: contact</u> <u>information for key staff, floorplan, security and exterior lighting plan, health and safety</u> <u>protocols, occupancy policies, intake procedures and tracking outcomes, and an outreach plan</u> <u>for surrounding property owners and residents.</u>
- 2. <u>A log of each person receiving temporary housing must be kept, including the person's name,</u> <u>last place of residence, and a photo of the person and/or their government issued identification.</u> <u>Such logs are to be submitted to the Rolla Police Department upon request.</u>
- 3. <u>The operator must conduct a background check on the MO Sex Offender Registry and MO</u> <u>Casenet before any person may reside at the property for more than three (3) days.</u>
- 4. <u>Any facility providing overnight shelter services must be located a minimum of 1,000 feet from</u> any other property operating an overnight shelter facility.
- 5. <u>Unless specifically permitted as a family or youth shelter, overnight shelters must be located a</u> <u>minimum of 500 feet from any school, playground, or daycare, as measured from the closest</u> <u>point of the shelter facility to the closest point of such school, playground, or daycare.</u>
- 6. <u>The operator must enforce a policy of prohibiting alcohol or illegal drug use on the property.</u>
- 7. <u>Security cameras are required at a minimum to film any persons using the building entrances,</u> <u>exits and outdoor assembly areas.</u> <u>Such recordings shall be maintained for at least 72 hours and</u> <u>made available for law enforcement if a crime is alleged or committed.</u>
- 8. <u>Adequate off-street parking for employees, volunteers, and any residents with vehicles must be</u> <u>provided or made available through written agreements.</u>
- 9. The operator of such facility must allow City Representatives, access to monitor the operation for compliance with the city codes, any conditions of approval, and any other directives to mitigate impact to surrounding properties. If the director finds any deficiencies, the director must notify the operator and provide 15 days to bring the operation into compliance (unless a life-safety condition exists in which immediate action is required). If the operator fails to correct the deficiencies, the Community Development Director is authorized to terminate the conditional use permit. The operator may appeal the termination to the City Council.
- 10. <u>An annual inspection fee of \$500 must be submitted prior to commencing operations and annually thereafter.</u>

Sec 42-225 Soup Kitchen Uses to 42-226. Reserved.

These Soup Kitchen Use requirements are intended to help mitigate the impacts of a soup kitchen use. If not properly managed, the use can have severe impacts to surrounding properties. Such facilities should generally be located such that clients will have easy access by transit or walking. Any Soup Kitchen Use use must adhere to the following requirements:

- <u>A written operations plan must be submitted and approved by the Chief of Police and</u> <u>Community Development Director. The plan must include the following information: contact</u> <u>information for key staff, floorplan, security and exterior lighting plan, health and safety</u> <u>protocols, occupancy policies, and outreach plan for surrounding property owners and</u> <u>residents.</u>
- 2. If an outdoor congregation area is provided and such area must be screened from view from adjacent properties and streets if within 25 feet of such property or street.
- 3. <u>The operator must enforce a policy of prohibiting alcohol or illegal drug use on the property.</u>
- 4. <u>Security cameras are required at a minimum to film any persons using the building entrances.</u>
- 5. <u>Adequate off-street parking for employees, volunteers, and any residents with vehicles must be</u> <u>provided or made available through written agreements.</u>
- 6. The operator of such facility must allow the Development Services Director, or designee, access to monitor the operation for compliance with the city codes, any conditions of approval, and any other directives to mitigate impact to surrounding properties. If the director finds any deficiencies, the director must notify the operator and allow 30 days to bring the operation into compliance. If the operator fails to correct the deficiencies, the director is authorized to terminate the conditional use permit. The operator may appeal the termination to the City Council.
- 7. <u>An annual inspection fee of \$300 must be submitted prior to commencing operations and annually thereafter.</u>

Sec. 42-226. Transitional Housing Uses.

Such facilities must be located a minimum of 500 feet from another transitional housing facility located on a separate property.

DIVISION 16. CONDITIONAL USE PERMITS (for reference; no proposed text amendments)

Sec. 42-234. Purpose of Conditional Use Permits

The conditional use permit procedure is designed to provide the Planning and Zoning Commission and the City Council with an opportunity for discretionary review of requests to establish uses or construct structures which may not be specifically allowed in a given zoning district, but may be deemed desirable or in the public interest to locate in that zoning district. The purpose of the review is to determine whether the proposed location of the use or structure is consistent with the overall intent of the zoning district regulations and to permit the imposition of conditions designed to minimize or mitigate potential adverse effects. Conditional Use Permits do not constitute a zoning change and only allow for a designated use, on a specific lot or tract, within the established zoning district. Conditional Use Permits shall not be required within the Planned Unit Development "PUD" District.

Sec. 42-234.1. Procedures.

In order for an applicant, who may be the property owner(s) or any person having a contractual interest in the subject property, to initiate the review process for the approval of a Conditional Use Permit, the applicant or an agent of the applicant must submit a Conditional Use Permit application, a site plan, and the Conditional Use Permit application fee found in the Fee Schedule in Section 42.143.1 of the Rolla Planning and Zoning Code. A public hearing shall be held for such proposals and the Community Development Department shall notify the public of the hearing and proposal according to the prescribed procedures and standards described in Section 42-143 of the Rolla Planning and Zoning Code. The application and site plan shall contain the information described below.

- 1. The Conditional Use Permit application shall contain the following information:
 - 1. The names, addresses, signatures, and contact information for both the applicant and, if applicable, the agent of the applicant.
 - 2. The legal description of the property;
 - 3. The zoning classification and present use of the property;
 - 4. A description of the proposed conditional use;
 - 5. A Site Plan in accordance with this Section;
 - 6. A statement describing how the proposed conditional use will comply with the applicable standards of this Section; and
 - 7. A statement describing how the proposed conditional use is to be designed, arranged, and operated will be submitted in order to ensure that future development, which is consistent with District regulations, will not be prevented or made unlikely and that the value, use, and reasonable enjoyment of such property will not be impaired or adversely affected.
- 2. Site Plan content.
 - 1. Approximate location of proposed and existing designated uses or buildings and other structures, including adjoining property, as well as parking and open areas shall be indicated for the proposed conditional use and adjacent property;
 - 2. Existing and proposed contours at vertical intervals of not more than five (5) feet referred to sea level datum. Flood plain areas shall be delineated;
 - 3. Approximate location of all isolated trees having a trunk diameter of six (6) inches or more, all tree masses and proposed landscaping/screening plan;

- 4. An elevation view of the site showing preliminary building form (new construction only);
- 5. Proposed ingress and egress to the site, including right-of-way and pavement width for proposed and existing streets;
- 6. A plan for the provision of sanitation and drainage facilities;
- 7. The location, lighting and type of signs and the relationship of signs to traffic control;
- 8. The location and number of required off-street parking areas; and
- 9. The location of existing utilities.

Sec. 42-234.2. Burden of Proof/Standards.

In presenting any application for a Conditional Use Permit, the burden of proof shall rest with the applicant to clearly establish that the proposed conditional use shall meet the following standards:

- 1. The proposed conditional use complies with all applicable provisions of the applicable District regulations.
- 2. The applicant has demonstrated through the provision of a traffic impact study or other acceptable method that the proposed conditional use at the specified location will not adversely affect the safety of the motoring public and pedestrians using the facility and surrounding area from traffic congestion or other hazards.
- 3. The location and size of the conditional use, the nature and intensity of operation involved in or conducted in connection with it, and the location of the site with respect to streets giving access to it are such that the conditional use will not dominate the immediate neighborhood so as to prevent development and use of neighboring property in accordance with the applicable zoning District regulations or the policies of the Rolla Comprehensive Plan. In determining whether the conditional use will so dominate the immediate neighborhood, consideration shall be given to:
 - 1. The location, nature and height of buildings, structures, walls, and fences on the site,
 - 2. The nature and extent of proposed landscaping and screening on the site,
 - 3. The noise characteristics of the use compared to the typical use in the District and any reduction solutions;
 - 4. The potential glare of vehicles and stationary lights on site and any measures employed to mitigate their impact;
 - 5. Sign location, type, size, and lighting, and
 - 6. The impact on or potential interference with any easements, roadways, driveways, rail lines, utilities and storm water management systems. Off-street parking and loading areas will be provided in accordance with the standards set forth in this Article.
- 4. Adequate utility, drainage, and other such necessary facilities have been or will be provided.
- 5. The proposed uses where such developments and uses are deemed consistent with good planning practice; can be operated in a manner that is not detrimental to the permitted developments and uses in the district; can be developed and operated in a manner that is visually compatible with the permitted uses in the surrounding area; and are deemed essential, convenient, or desirable to preserve and promote the public health, safety, and general welfare of the City of Rolla.

Sec. 42-234.3. Public Hearing.

- 1. The Planning and Zoning Commission in accordance with the provisions of this Article shall hold a public hearing on the application for a Conditional Use Permit.
- 2. Subsequent to the public hearing, the Community Development Director shall certify that the application is complete and shall prepare a report to the Planning and Zoning Commission. Upon receipt of said report and after the holding of a Public Hearing, the Commission shall recommend to the City Council approval or denial of the Permit.

Sec. 42-234.4. Approval or Denial of a Permit by the Planning and Zoning Commission.

- 1. In recommending approval of conditional uses, the planning and Zoning Commission shall impose such conditions as it determines necessary. Said conditions shall include but not be limited to the following:
 - 1. Permitted uses, including maximum floor area;
 - 2. Performance standards;
 - 3. Height limitations,
 - 4. Minimum yard requirements;
 - 5. Off-street parking and loading requirements;
 - 6. Sign regulations;
 - 7. Minimum requirements for Site Plans; and
 - 8. Time limitations for commencement of construction.
- 2. Upon denial by the Planning and Zoning Commission of an application for a Conditional Use Permit, the Community Development Director shall notify the applicant of such recommendation. If no appeal is filed, the application shall be deemed denied. No subsequent application for a Conditional Use Permit with reference to the same proposed use shall be filed by any applicant until the expiration of twelve (12) months after the denial.

Sec. 42-234.5. Appeal of Denial Recommendation.

Upon the recommendation of denial by the Planning and Zoning Commission of an application, the applicant may file an appeal with the City Council requesting a determination by that body. A Notice of Appeal shall be filed within ten (10) days after the Commission's hearing is concluded. An appeal shall be in writing and shall be filed in duplicate with the City Clerk. The applicant shall have an additional thirty (30) days to file the actual appeal. The appeal shall specifically state how the application, as initially filed or subsequently modified, meets the criteria set forth in these regulations.

Sec. 42-234.6. Protest of the Commission's Decision.

A protest against a proposed Conditional Use Permit may be filed in accordance with the provisions of this Article that address protest petitions for zoning cases.

Sec. 42-234.7. City Council Review.

In any case, subsequent to proper notification as described above, the City Council may affirm, reverse or modify, in whole or in part, any determination of the Planning and Zoning Commission.

Sec. 42-234.8. Permit Effective-When.

The Conditional Use Permit shall become effective upon approval by the City Council. In the event that some additional approval is required by some other governmental authority or agency, the permit request shall not be acted upon until that approval is received.

Sec. 42-234.9. Final Site Plans.

Subsequent to the effective date of the Conditional Use Permit, a Final Site Plan shall be submitted for review by the Community Development Director to determine compliance with the specified conditions of the permit. The plan shall contain the minimum requirements established in the conditions governing the permit. No building permits or authorization for improvement or development for any use requested under provisions of this permit shall be issued prior to the effective date of the Final Site Plan. The Final Site Plan shall be retained on file in the office of the Community Development Director.

Sec. 42-234.10. Procedure to Amend a Conditional Use Permit or Site Plan.

In order to amend an existing Conditional Use Permit or to amend the Site Plan approved for a Conditional Use Permit, the following procedures shall be executed:

- 1. To amend a Conditional Use Permit
 - The property owner or his/her/their agent shall submit a Conditional Use Permit Amendment application to request amendments to such a permit's conditions. The Community Development Director shall evaluate the request for consistency in purpose and content with the nature of the proposal as originally advertised for public hearing. A report shall be formulated that outlines the findings of such an analysis.
 - 2. The Community Development Director shall then forward the request and his/her report to the Planning and Zoning Commission. The Commission shall review the proposed amendments and file a report with the City Council in which the Commission shall recommend to grant, deny, or modify the requested condition amendments. If the Commission determines that the requested amendments are not consistent in purpose and content with the nature of the proposal as originally advertised for public hearing, the Commission may require that a new public hearing on the matter be held. If a new public hearing is ordered for the amendment, the amendment becomes a major amendment and the applicant must pay the major amendment fee listed in Section 42.143.1 of the Rolla Planning and Zoning Code. A public hearing shall be held for such proposals and the Community Development Department shall notify the public of the hearing and proposal according to the prescribed procedures and standards described in Section 42-143 of the Rolla Planning and Zoning Code.
- 2. To amend the Site Plan:
 - The property owner or his/her/their agent shall submit a Conditional Use Permit Amendment application and an amended Site Plan in order for such an amended Site Plan to be considered for approval. The Community Development Director shall evaluate the request for consistency in purpose and content with the nature of the

proposal as originally approved by the City Council.

- 2. If the Community Development Director determines that the proposed amendment to the Site Plan is not in conflict with the Final Site Plan and meets all conditions of the Conditional Use Permit, the Community Development Director may approve said amended Plan. The approved Site Plan shall be retained on file in the office of the Community Development Director.
- 3. If the Community Development Director determines that the amended Site Plan is not consistent in purpose and content with the Final Site Plan, the Community Development Director shall report this conclusion to the applicant and the Planning and Zoning Commission. In which case, the entire review process for the submittal of Conditional Use Permits shall be conducted for the amendment's approval. If the entire Conditional Use Permit approval process is required for the amendment, the amendment to the site plan becomes a major amendment and the applicant must pay the major amendment fee listed in Section 42.143.1 of the Rolla Planning and Zoning Code. A public hearing shall be held for such proposals and the Community Development Department shall notify the public of the hearing and proposal according to the prescribed procedures and standards described in Section 42-143 of the Rolla Planning and Zoning Code.

Sec. 42-234.11. Time Limit of Conditional Use Permits.

Conditional Use Permits shall be valid for an unlimited period unless a lesser period shall be provided in a particular permit. Upon the expiration of the time limit specified in a particular permit, the property owner may request that the Conditional Use Permit be reviewed by the City Council, which may extend it for an unlimited period or for a specified additional period of years.

Sec. 42-234.12. Failure to Commence Construction.

Unless otherwise stated in the Conditional Use Permit, substantial work or construction shall commence within one (I) year of the effective date of the permit, unless such time period is extended through appeal to the City Council. If no extension of time is granted the permit shall terminate.