

#### AGENDA

#### The City of Rolla Planning & Zoning Commission Rolla City Council Chambers, 901 North Elm Street Tuesday, July 11, 2023 at 5:30 PM

#### **Commission Members:**

Chairman Russell Schmidt, Vice-Chairman Monty Jordan, Secretary-Treasurer Robert Anderson, Nathan Chirban, Kevin Crider, Janece Martin, Monte Shields, Steve Davis, Vacant

I. APPROVE MINUTES: Review of the Minutes from the Planning and Zoning Commission meeting held on Tuesday, June 13, 2023

#### **II. REPORT ON RECENT CITY COUNCIL ACTIONS:**

- 1. <u>ZON23-04:</u> Rezoning of 71 Rose Ct from the R-1, Single-family district to the R-2, Two-family district
- **III. NEW BUSINESS:** 
  - 1. <u>SUB23-02:</u> Final Plat of Ozark Terrace, 3<sup>rd</sup> Addition, a minor subdivision to subdivide one residential lot into two lots at 514 Keeton Rd

#### **IV. PUBLIC HEARING:**

- 1. <u>ZON23-05:</u> Rezoning of a portion of 514 Keeton Rd from the R-1, Single-family district to the R-2, Two-family district
- V. OLD BUSINESS:
  - 1. <u>TXT23-01:</u> Amendment to Chapter 42, Sections 42.141 Definitions and 42.233.01-42.233.03, pertaining to zoning regulations of Marijuana businesses
- VI. OTHER BUSINESS/REPORTS FROM THE CHAIRPERSON, COMMITTEE, OR STAFF:

NONE

VII. CITIZEN COMMENTS:

NEXT MEETING DATE:

Tuesday, August 15, 2023

#### MINUTES ROLLA PLANNING AND ZONING COMMISSION MEETING ROLLA CITY HALL COUNCIL CHAMBERS TUESDAY, JUNE 13, 2023

Presiding:	Russell Schmidt, Chairperson
<u>Commission Members Present:</u>	Monty Jordan, Janece Martin, Kevin Crider, Nathan Chirban, Robert Anderson
Commission Members Absent:	Monte Shields, Steve Davis
I. APPROVE MINUTES:	Review of the Minutes from the Planning and Zoning Commission meeting held on Tuesday, May 9, 2023. <b>Chairperson Russell Schmidt approved the minutes as</b>

printed and distributed.

#### **II. REPORT ON RECENT CITY COUNCIL ACTIONS:**

- 1. <u>ZON23-03:</u> Rezoning of property at the SW Corner of Richard Dr and Curtis Dr from the C-1, Neighborhood Commercial district to the R-3, Multi-family district
- 2. <u>VAC23-01:</u> Vacation of the rights-of-way of Park Street between 2<sup>nd</sup> Street and the railroad

#### **III. NEW BUSINESS:**

#### **IV. PUBLIC HEARING:**

1. <u>ZON23-04:</u> Rezoning of 71 Rose Ct from the R-1, Single-family district to the R-2, Two-family district

Tom Coots presents the staff report.

Schmidt opens the public hearing. Seeing no questions from the audience, he closes the public hearing.

**Nathan Chirban** asks if there was any opposition to the rezoning in that neighborhood. **Coots** states he did not hear from any citizens that were against the request.

<u>A motion is made by Monty Jordan, seconded by Janece Martin, to recommend approval to</u> <u>the City Council to rezone the subject property from R-1 to R-2. A roll call vote on the motion</u> <u>showed the following: Ayes: Anderson, Chirban, Crider, Jordan and Martin. Nays: None. The</u> <u>motion passes unanimously.</u>

NONE

2. <u>TXT23-01:</u> Amendment to Chapter 42, Sections 42.141 Definitions and 42.233.01-42.233.03, pertaining to zoning regulations of Marijuana businesses

**Coots** presents the staff report.

**Schmidt** asks if the final wording of the state law will be completed before a new location is approved in October. **Coots** comments that the constitutional amendment is not being changed, but the state is making adjustments to their rules. He mentions this is unlikely to affect the decision of the Commission or clarify what locations the dispensaries can locate or change the 1,000 foot separation.

**Chirban** asks how the separation rule applies between facilities or from neighboring churches, parks, or schools. **Coots** states the 1,000 foot distance as a person could legally walk measures the distances from neighboring structures. Between facilities, this distance is measured as a straight line.

Schmidt opens the public hearing. Seeing no questions from the audience, he closes the public hearing.

**Chirban** suggests the Commission consider changing the existing separation distance in Rolla's ordinance since the state is using a different method of measuring. **Coots** recommends tabling the case to calculate numbers to see what works best. **Kevin Crider** mentions measuring the existing businesses to get an idea of where future facilities will be.

**Schmidt** asks if the state gives guidance on how they will measure the separation of medical marijuana dispensaries. **Coots** says the state legislation left it up to the cities to decide. There is a possibility of new adjustments to the state rules for these locations.

Janece Martin asks if an existing dispensary in Rolla met the 1,000 foot distance. Coots states he is unsure. Chirban asks if it is within this distance, would it then be a nonconforming use. Coots comments they would still be able to stay open and the Commission could use them as a standard for future facilities.

**Schmidt** asks if both the medical and adult use dispensaries could be measured the same way in Rolla. **Coots** comments he will check with the statutes.

<u>A motion is made by Janece Martin, seconded by Nathan Chirban, to table the case to the next</u> <u>meeting on July 11. A roll call vote on the motion showed the following: Ayes: Anderson,</u> <u>Chirban, Crider, Jordan and Martin. Nays: None. The motion passes unanimously.</u>

#### V. OLD BUSINESS:

#### VI. OTHER BUSINESS / REPORTS FROM COMMITTEE OR STAFF:

1. <u>Discussion</u>: Announcement of Old Town Neighborhood Plan project and neighborhood meeting to be held June 15, 2023 at 6:00 at Eugene Northern Community Hall

**Coots** presents the project.

**Chirban** asks what the goals are for the neighborhood plan. **Coots** states the plan will cover the infrastructure, examine the zoning to ensure it is appropriate and try to correct problems and issues.

#### VII. CITIZEN COMMENTS:

NONE

Meeting adjourned: 6:00 p.m. Minutes prepared by: Sarah West

**NEXT MEETING:** 

Tuesday, July 11, 2023

NONE



Meeting Date:	July 11, 2023
Subject:	Ozark Terrace, 3 <sup>rd</sup> Addition: A Minor Subdivision to subdivide one residential lot into two lots at 514 Keeton Rd
Background:	The applicant seeks to subdivide the lot into two lots. Lot 13B has the existing house and faces Keeton Rd.
	Lot 13A would be intended for construction of a duplex facing Lions Club Rd. Lot 13A is also proposed to be rezoned from the R-1, Single-family district to the R-2, Two-family district. The rezoning and subdivision have been submitted concurrently because the rezoning is not necessary to subdivide the property. The lot is divided by an existing sewer line. The lot line between the two lots is located to allow for enough space for the proposed duplex and meet all setbacks.

#### Application and Notice:

Applicant/Owner -	Shawn Coverdell
Public Notice -	https://www.rollacity.org/agenda.shtml
City Council Date -	July 17, 2023

#### **Property Details:**

Current zoning -	R-1, Single-family (proposed to rezone Lot 13A to R-2, Two-family)
Current use -	Single-family and vacant/undeveloped
Land area -	Lot 13A: 0.29 (~12,600 SF); Lot 13B: 0.17 (~7,400 SF)

#### Public Facilities/Improvements:

Streets -	The subject property has frontage on Lions Club Rd, a major arterial road; and Keeton Rd, a local street.
Sidewalks -	Sidewalks are not located adjacent to the property. Sidewalks may be required at the time of redevelopment.
Utilities -	The subject property should have access to all needed utilities, although utilities for Lot 1 are proposed to be provided by a utility easement.
Comprehensive Plan:	The Comprehensive Plan designates the subject property as being appropriate for Medium/High Density Residential uses.

#### Discussion:

The proposed plat appears to meet all zoning and subdivision requirements. Direct access to Lions Club Rd would be permitted at this location.

#### Findings:

- 1. The proposed minor subdivision would subdivide one residential lot into two lots.
- 2. The plat appears to be in compliance with all applicable zoning, subdivision, and other requirements.

#### Alternatives:

- 1. Find the request meets all applicable requirements and recommend the City Council approve the request.
- 2. Find that the request could meet all applicable requirements with the imposition of reasonable conditions and recommend that the City Council conditionally approve the request.
- 3. Find that the request does not meet all applicable requirements and recommend that the City Council deny the request.
- 4. Find that additional information and discussion is needed prior to making a recommendation and table the request to a certain date.

Prepared by:	Tom Coots, City Planner
Attachments:	Area Map, Application, Revised Plat







#### **Project Information:**

Case No: SUB23-02 Location: 514 Keeton Rd Applicant: Shawn Coverdell Request:

Minor Subdivision to subdivide into two residential lots

 $\odot$ 

#### For More Information Contact:

Tom Coots, City Planner tcoots@rollacity.org

> (573) 426-6974 901 North Elm Street City Hall: 2<sup>nd</sup> Floor 8:00 – 5:00 P.M. Monday - Friday

<u>R</u> C	<b>Sity of</b> <b>LLA</b> 3 6 4 - 5 3 3 3 + w w w .	DEVE DEP 901 N Roll	MUNITY LOPMENT ARTMENT North Elm St a, MO 65401 D. Box 979 mdev
	SUBDIVISION	APPLICATION	
Contact Inf	ormation:	Property/Request Information:	
Name(s) Mailing Address City, State, Zip Phone Email	er: huwn Coverdell 1020 Quail Nest Dr. Polla Mu 65401 573 Zui 1172 Coverdell& hotmail, com ant (If Different Than Property Owner):	Request:       Sketch Plat         Major Subdivision         Minor Subdivision         Replat         Subdivision Variation         Vacation of ROW         5/14         Keefon         Property Address/Location $k-1$ Property Zoning         Investigation $k-1$ Number of existing and new lots propose         OT ALK TERATE 3L0         Name of Subdivision	on ance V/easement
Email			
	Completed Application Form	ON CHECKLIST:	
Applicant Checks Boxes	Agent Letter (If Applicable) Filing Fee - \$300 (Major Subdivision)	+ Recording Fee (\$44 or \$69) paper copy and pdf version) Vacation Exhibit	الالم PIN City Staff Verifies

### OFFICE USE ONLY:

PC Hearing Date: 7.11.23 DRC Meeting Date: 6.20,23 Case No: SUB 23.02 CC Hearing Date: 7. 17. 93/8.7.23 Submission Date: 6.16.23 Advertise By:

UPDATED 8/1/2019

(Optional) Sketch Plats must include the following information (Section 42-32.1):

- 1. Proposed subdivision name, contact information for property owner, north arrow, scale, date.
- 2. Location map, general dimensions of property lines, existing easements, ROW's, buildings, cemeteries, watercourses, flood areas, contours, ect.
- 3. Name, location, dimensions of existing streets; name, width, classification or proposed streets and alleys.
- 4. Existing utilities and stormwater management facilities on and adjacent to property.
- 5. Location, dimensions, and configuration of proposed lots.
- 6. Location and general layout of proposed water and sewer lines.

Preliminary Plats must include the following information (Section 42-32.2):

- 1. Legal description and boundary line.
- 2. Name and location of adjoining existing subdivisions, streets, ROW widths, alleys, property lines, ect.
- 3. Proposed streets with width, centerline, grade, length; dimensions of easements and alleys, ect.
- 4. Existing property lines, buildings, and utilities.
- 5. Arrangement, location, dimensions of proposed lots with area, line bearings, angles, and setbacks.
- 6. Location, dimensions, and area of land to be dedicated or reserved for common ownership.
- 7. Contour lines, water courses, ravines, culverts, bridges, ponds, ect.
- 8. Proposed sewer lines, storm sewer lines, drainage facilities, bridges, ect. and easements

Final Plats must include the following information (Section 42-32.3):

- 1. Items shown on Preliminary Plat except contours, land features, street grades, and utilities.
- 2. Plat restrictions and restrictive covenants regarding building permits.
- 3. Dedication deeding for easements, streets, alleys, parkland, ect.
- 4. Access limitation and improvement acceptance notes.
- 5. Planning and Zoning Commission and City Council approval.
- 6. City and County tax release.
- 7. Surveyors and Recorders Certificate.

Note: A Major Subdivision must include a Preliminary Plat. A Major Subdivision is a subdivision which creates (5) or more lots and/or requires the extension of streets.

**Vacations** of rights-of-way or easements must include a Vacation Exhibit which shows property lines, buildings, utilities or public infrastructure within 30 feet of the area to be vacated. Property lines and building locations must be based on a survey. Utility locations may be from field observations, GIS, utility companies, and/or field markings.

#### Acknowledgement and Authorization:

The owner(s) understand and agree that the application will be placed on hold until a complete application and all required items on the checklist are received. The owner(s) understand and agree to permitting employees of the City of Rolla to enter the subject property for purposes of posting a yard sign(s), retrieving the yard sign(s), taking photographs of the property/building(s), and investigating the property for pertinent information related to the request. Should ownership of the property change after the application is submitted, authorization is required from the new owner to continue with the review of the request, or the request will be withdrawn from consideration. The undersigned understands that refunds may be provided if the request is withdrawn prior to the Planning Commission hearing, less any costs already incurred.

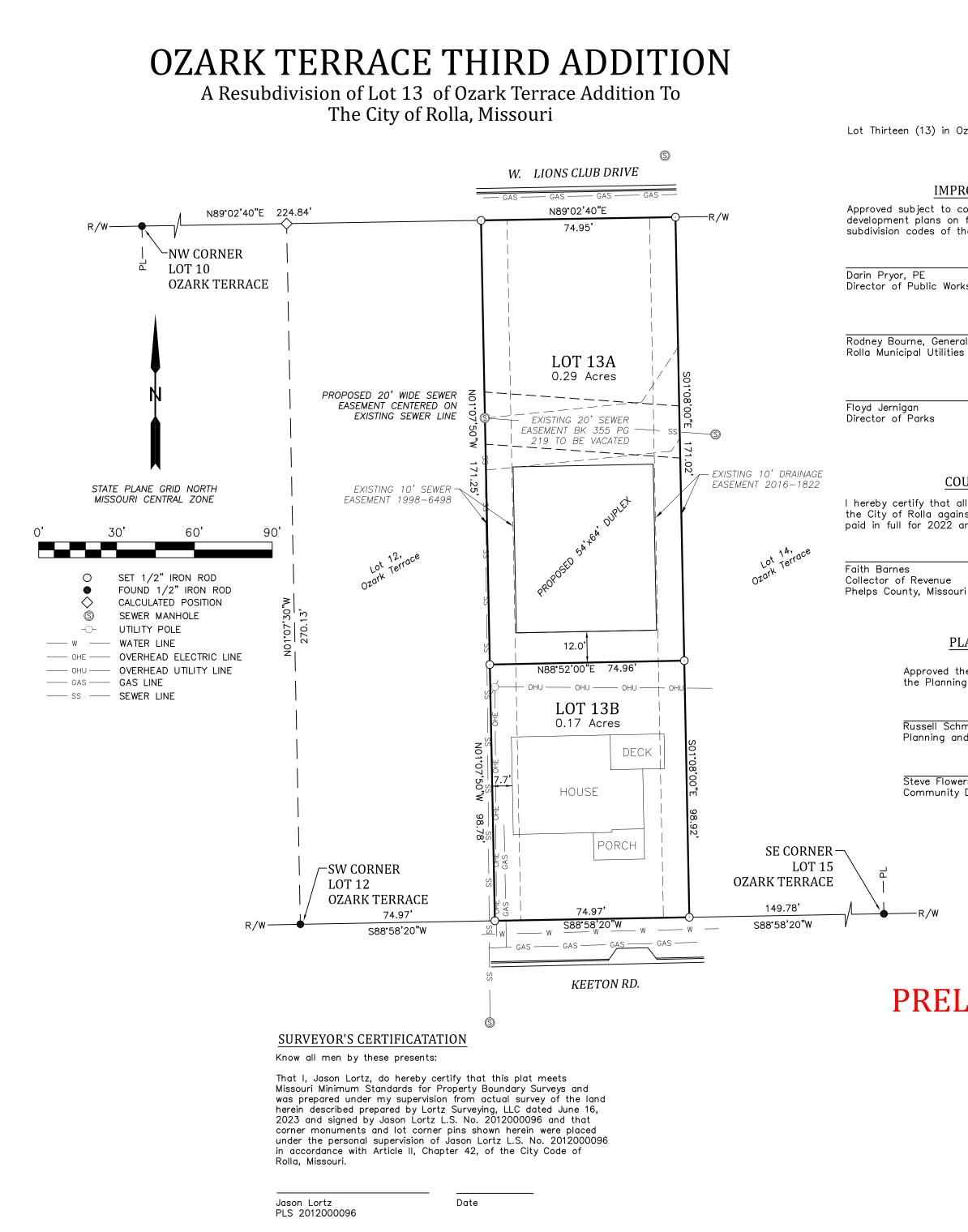
Property Owner(s Shuwn Coverdell Print

Applicant/Agent (If Different From Owner)

Sign

Print

Sign



DESCRIPTION

Lot Thirteen (13) in Ozark Terrace Addition to the City of Rolla, Missouri.

#### **IMPROVEMENT ACCEPTANCE**

Approved subject to construction of improvements in accordance with development plans on file with the City of Rolla. this plat meets current subdivision codes of the City of Rolla.

E blic Works	Date
e, General Manager Utilities	Date

Date

#### **COUNTY & CITY TAX RELEASE**

I hereby certify that all property taxes levied by the County of Phelps and the City of Rolla against the real estate described on this plat have been paid in full for 2022 and all prior years.

Date

#### PLANNING AND ZONING APPROVAL

Approved the day of 2023, the Planning and Zoning Commision of Rolla, Missouri. 2023, by

Russell Schmidt, Chairman Planning and Zoning Commission

Steve Flowers Community Development Director DEDICATION

Whereas, Shawn P. Coverdell, therein called ("DEDICATOR") is the owner of the premises described on this plat, and

Whereas, DEDICATOR desires to subdivide the land as shown on this plat with said subdivision to be named "OZARK TERRACE THIRD ADDITION".

DEDICATOR does hereby dedicate to the public use forever all easements shown upon this plat and subdivides the premises shown on this plat so that all of said premises will now be known as "OZARK TERRACE THIRD ADDITION".

DEDICATOR does further grant to all political subdivisions and public utilities providing utility services to the land described on this plat the right to install and maintain electrical, sanitary sewer, water, storm water, telephone, cable television, and natural gas lines within and along those places which are designated as utility easements on this plat.

In witness whereof, the DEDICATOR has executed this dedication this \_\_\_\_\_day \_, 2023.

by: Shawn P. Coverdell

State of Missouri ` > ss.

County of Phelps )

On this\_\_\_\_ day of \_\_\_\_ , 2023, before me personally appeared Shawn P. Coverdell, to me known to be the person described in and who executed the same as their free act and deed.

In testimony whereof, I have hereunto set my hand and affixed my official seal in the County and State aforesaid, the day and year first above written.

Notary Public

Louis J. Magdits, IV

Mayor, City of Rolla

Lorri Thurman

City Clerk

My commission expires

#### ACKNOWLEDGMENT OF APPROVAL BY CITY COUNCIL

This is to acknowledge that the City Council of the City of Rolla, Missouri has by ordinance duly adopted and approved this plat and has authorized the same to be filed for record in the Office of the Recorder of Deeds, Phelps County, Missouri.

## PRELIMINARY

#### NOTES

- 1. Type Urban Accuracy Standards.
- 2. Parent Title Reference: 2022-5187.
- 3. Field work performed in June 2023.
- 4. A current title report has not been furnished to the land surveyor by the client, and no investigation has been conducted as to the present status of easements or other restrictive conditions affecting the subject land.



Date

Date



Meeting Date: July 11, 2023

July 11, 2025

Subject:Map Amendment (rezoning): A portion of 514 Keeton Rd from the R-1, Single-family<br/>district to the R-2, Two-family district

Background:The applicant seeks to construct a duplex on the subject property. The applicant has<br/>submitted a minor subdivision for concurrent review. Only the northern lot of the<br/>subdivision is proposed to be rezoned.

#### **Application and Notice:**

Applicant/Owner -	Shawn Coverdell
Public Notice -	Letters mailed to property owners within 300 feet; Legal ad in the Phelps County Focus;
	signage posted on the property; <a href="https://www.rollacity.org/agenda.shtml">https://www.rollacity.org/agenda.shtml</a>
City Council Date -	July 17, 2023

#### **Property Details:**

Current zoning -	R-1, Single-family to be rezoned to R-2, Two-family
Current use -	Vacant/undeveloped
Proposed use -	Two-family
Land area -	About 12,600 Sq. Ft.

#### **Public Facilities/Improvements:**

Streets - Sidewalks -	The subject property has frontage on Lions Club Rd, a major arterial road. Sidewalks are not located adjacent to the property. Sidewalks may required at the time of development.
Utilities -	The subject property should have access to all needed public utilities.
Comprehensive Plan:	The Comprehensive Plan designates the property as being appropriate for Medium/High Density Residential uses.
Discussion:	The subject property is located adjacent to Lions Club Road, in an area of residential uses, but between commercial lots at the ends of the block. Public Works will allow direct access to Lions Club Rd in this area.
	Single-family uses may not be appropriate adjacent to a major roadway. Given the location between commercial uses, it is possible that the strip along Lions Club Road may also be appropriate for commercial uses. However, the adopted Comprehensive Plan indicates that higher density residential uses should be appropriate in this location. Other duplex lots fronting on Lions Club Rd are located about a block away.

#### **Rezoning Approval Criteria:**

A rezoning application must be reviewed to ensure that the following criteria are considered:

- 1. Consistency with the intent of the adopted Comprehensive Plan;
- 2. Changed or changing conditions in the neighborhood;
- 3. Compatibility with the uses permitted in the immediate vicinity;
- 4. Adequacy or availability of utility service and facilities;
- 5. Impacts on vehicular and pedestrian traffic safety;
- 6. Correction of an error in the application of this Article;
- 7. Viability of economic uses of the subject property if the proposed rezoning is denied; and
- 8. Relevant information submitted at the public hearing.

#### Findings:

- 1. The Comprehensive Plan does designate the subject property as being appropriate for medium/highdensity residential uses.
- 2. R-2 lots with duplexes fronting on Lions club Rd are located about a block away.
- 3. Direct access to Lions Club Rd would be permitted at this location.

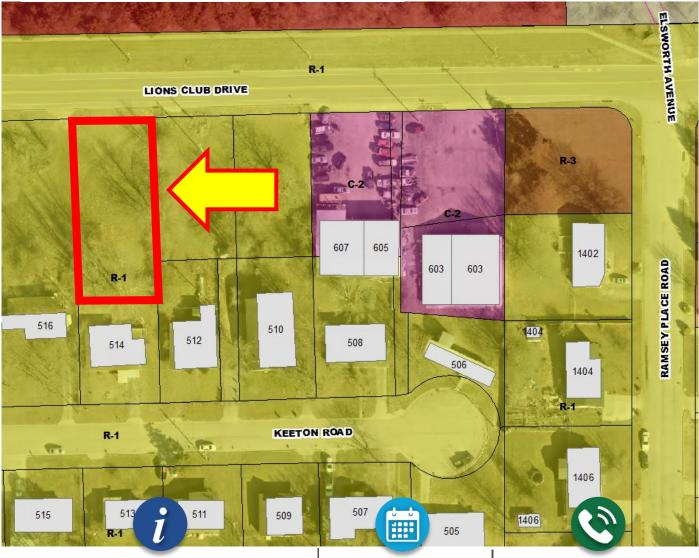
#### Alternatives:

- 1. Find the request meets the criteria for approval and recommend the City Council approve the request for a map amendment (rezoning) of the subject property.
- 2. Find that the proposed map amendment (rezoning) is not an appropriate use for the property and recommend that the City Council deny the request.
- 3. Find that additional information and discussion is needed prior to making a recommendation and table the request to a certain date.

Prepared by:	Tom Coots, City Planner
Attachments:	Public Notice Letter; Application



## **PUBLIC NOTICE**



#### **Project Information:**

Case No: ZON23-05 Location: 514 Keeton Rd Applicant: Shawn Coverdell Request:

Rezoning from R-1, Single-family Residential to R-2, Two-family Residential

#### **Public Hearings:**

Planning and Zoning Commission July 11, 2023 5:30 PM City Hall: 1<sup>st</sup> Floor

City Council July 17, 2023 6:30 PM City Hall: 1<sup>st</sup> Floor

#### For More Information Contact:

Tom Coots, City Planner tcoots@rollacity.org

> (573) 426-6974 901 North Elm Street City Hall: 2<sup>nd</sup> Floor 8:00 – 5:00 P.M. Monday - Friday



#### Who and What is the Planning and Zoning Commission?

The Planning and Zoning Commission is an appointed group of citizens from Rolla who are charged with hearing and deciding land use applications, such as zoning and subdivisions. The Commission takes testimony and makes a recommendation to the City Council.

#### What is a Rezoning (Map Amendment)?

A Rezoning is a request to change the zoning of a property from one zoning district to another. Usually a rezoning would allow for a property to be used differently than in the past, or may allow for development or redevelopment.

#### What is Zoning?

The City of Rolla has adopted zoning regulations that divide the city into separate areas that allow for specified uses of property. For example, generally only residential uses are allowed in residential zones; commercial uses in commercial zones; etc..

#### How Will This Impact My Property?

Each case is different. Adjacent properties are more likely to be impacted. Please contact the Community Development Office at (573) 426-6974 if you have any questions.

#### What If I Have Concerns About the Proposal?

If you have any concerns or comments, please try to attend the meeting. You may learn details about the project at the meeting. You will be given an opportunity to ask questions or make comments.

You do have the right to gather signatures for a petition. If a petition is received by 30% of the land owners (by land area) within 185 feet of the subject property, such request would require approval of 2/3 of the City Councilors. Please contact the Community Development Office for a property owner list.

#### What If I Cannot Attend the Meeting?

Please try to attend the meeting if you have any questions or concerns. However, if you are unable to attend the meeting, you may provide written comments by letter or email. These comments will be presented to the Board.

#### What If I Have More Questions?

Please contact the Community Development Office if you have any additional questions.



## **PUBLIC NOTICE**

#### LEGAL DESCRIPTION

Lot 13A, Ozark Terrace Third Addition, Rolla, Phelps County, Missouri

	pd cc	
<b>City of</b> <b>ROLLA</b> 573-364-5333 + www.	COMMUNITY DEVELOPMENT DEPARTMENT 901 North Elm St Rolla, MO 65401 P.O. Box 979 rollacity.org/comdev	
LAND USE APPLICATION		
Contact Information:	Property/Request Information:	
Property Owner: Shuwn Couvedell Name(s) 11020 Quail Nest Dr Mailing Address Rolla Mo 65401 City, State, Zip 573 201 1172 Phone Coverdell @ hotma, 1, com Email Agent/Applicant (If Different Than Property Owner): Name Mailing Address City, State, Zip Phone Email	Request:       X       Rezoning          Planned Unit Development          Conditional Use Permit          Annexation          Text Amendment          Text Amendment          Text Amendment          Text Amendment          Text Amendment          Text Amendment          Text Amendment	
APPLICATION CHECKLIST:		
Completed Application Form   Agent Letter (If Applicable)   Filing Fee   \$375   Rezoning/CUP); \$475 (PUD); \$300 (CUP/PUD Amendment);   \$62:50 (Annexation for advertisement)   Legal Description (Unplatted and Irregular Lots Only)   Site Plan (If Applicable)   Letter of Request/Project Report (If Applicable)		
Case No: 2023-05 DRC Meeting Date: 6.20.33 PC Hearing Date: 7,11.33		
Submission Date: 6.13.23 Advertise By:	6.22.23 CC Hearing Date: 7.17.23 8.7.23	

UPDATED 8/1/2019

#### INFORMATION:

#### Rezonings (Map Amendments) are reviewed to meet the following criteria:

- 1. Consistency with the intent of the Rolla Comprehensive Plan.
- Changed or changing conditions in the neighborhood.
- 3. Compatibility with other properties in the immediate vicinity.
- 4. Adequacy of utility service and facilities.
- 5. Impact on vehicular and pedestrian traffic safety.
- 6. Correction of an error in the application of the zoning regulations.
- 7. Viability of economic use of the subject property if rezoning is denied.
- 8. Relevant information received at the public hearing.

#### PUD's (Planned Unit Developments) are reviewed to meet the following goals:

- 1. Implementation of the Rolla Comprehensive Plan.
- Efficient use of land to protect/preserve natural features of the land.
- 3. Harmonious and coherent site and building design to create a sense of place.
- 4. Direction of development to existing or proposed transportation and utility facilities.

CUP's (Conditional Use Permits) are reviewed to meet the following standards:

- 1. Compliance with zoning district regulations.
- 2. Impact to traffic or pedestrian safety and mitigation.
- 3. Not dominating the immediate neighborhood.
- 4. Provision of adequate parking facilities.
- 5. Adequacy of utilities and drainage facilities.
- 6. Compatibility with surrounding vicinity.

Annexation requests must include a notarized petition that includes the following statements:

- 1. That the all property owners or agents have signed the application.
- 2. That the property is not part of any incorporated municipality and is contiguous to the city of Rolla limits.
- 3. That the applicants request to be annexed as authorized by RSMo. Section 71.012.

Text Amendment requests must include a letter/report with includes the following:

- 1. Reasons for amending the codes and demonstrating that the request serves the general welfare and preserves the community interest.
- 2. Proposed modifications with proposed language in <u>underline</u> and language to be removed in strikethrough.

#### Acknowledgement and Authorization:

The owner(s) understand and agree that the application will be placed on hold until a complete application and all required items on the checklist are received. The owner(s) understand and agree to permitting employees of the City of Rolla to enter the subject property for purposes of posting a yard sign(s), retrieving the yard sign(s), taking photographs of the property/building(s), and investigating the property for pertinent information related to the request. Should ownership of the property change after the application is submitted, authorization is required from the new owner to continue with the review of the request, or the request will be withdrawn from consideration. The undersigned understands that refunds may be provided if the request is withdrawn prior to the Planning Commission hearing, less any costs already incurred.

Property Own Shawn Coverdell Print

Sign

Applicant/Agent (If Different From Owner)

Sign

Print

Print



Meeting Date: July 11, 2023

Subject:Text Amendment to Chapter 42, Sections 42.141 Definitions and 42.233.01-42.233.03,<br/>pertaining to zoning regulations of Marijuana businesses

Background:Medical Marijuana was approved in Missouri in 2019. The zoning code was amended in<br/>2019 to include medical marijuana uses and delineate zoning districts in which such<br/>businesses are allowed. Since that time, two medical marijuana dispensaries opened in<br/>Rolla.

Adult Use Marijuana was approved in Missouri in 2022. The state laws allowed for a process for existing medical marijuana dispensaries to be converted into dispensaries which could sell both medical marijuana and adult use marijuana. Both existing dispensaries in Rolla have received the state licenses to allow the conversion and currently sell marijuana and marijuana products as allowed by state law.

The Missouri Department of Health and Senior Services, which is charged with regulation of marijuana businesses, will begin issuing licenses for additional marijuana business locations in October, 2023.

The amendments to the zoning code are intended to modify the codes to essentially treat both medical marijuana businesses and adult use marijuana businesses the same by creating a definition to combine them together.

The state statutes also require that the adult use business separation requirements be measured in a certain way. The proposed amendment clarifies how each is measured in the event that a dispensary that only sells medical marijuana is proposed. The separation distance for adult use marijuana businesses is measured as one can legally walk, rather than a straight line. This makes producing maps to show where such uses may or may not be located almost impossible. Potential sites will have to be reviewed on a case-by-case basis.

The Planning and Zoning Commission conducted a public hearing at the June 13, 2023 meeting. The Commission voted to table the discussions to the July 11, 2023 meeting date to allow additional time for consideration. A map has been prepared to show the properties on which a dispensary is permitted and the locations of churches, schools, and daycares. Additional information will be presented at the meeting showing the impacts of the separation distances.

#### **Application and Notice:**

Applicant -	City of Rolla
Public Notice -	Phelps County Focus; <a href="https://www.rollacity.org/agenda.shtml">https://www.rollacity.org/agenda.shtml</a>
City Council Date -	July 17, 2023

#### Discussion:

The proposed amendment would allow for new marijuana businesses to be located in the city much the same as had been allowed for the medical marijuana businesses a few years ago. Additional businesses may be approved by the state later this year. The amendment will clarify where those businesses may locate in the city.

#### **Findings:**

- 1. The changes to the zoning code are needed as a result of changes to the state laws allowing adult use marijuana businesses.
- 2. The proposed revisions clarify that such businesses are treated the same as the medical marijuana businesses.
- 3. The separation requirements for adult use marijuana businesses is measured in a different way than was measured for the medical marijuana businesses.
- 4. Missouri DHSS will begin approving additional marijuana business licenses in October 2023.

#### **Alternatives:**

- 1. Find the proposed changes to the zoning code are necessary and recommend the City Council approve the proposed changes to the zoning code.
- 2. Find the proposed changes to the zoning code are necessary and recommend the City Council approve the proposed changes to the zoning code, with stated revisions.
- 3. Find that additional information and discussion is needed prior to making a recommendation and table to a certain date.

Prepared by:Tom Coots, City PlannerAttachments:Draft of proposed text amendment; Marijuana Dispensary Study Map

#### Sec 42.454 Medical Marijuana Uses

Definitions. The following definitions apply to the Medical Marijuana Uses section:

*Marijuana or Marihuana*: Cannabis Indica, Cannabis sativa, and Cannabis ruderals, hybrids of such species, and any other strains commonly understood within the scientific community to constitute marijuana, as well as seed thereof and resin extracted from the plant and marijuana-infused products. Marijuana does not include industrial hemp containing a crop-wide average tetrahydrocannabinol concentration that does not exceed three-tenths of one percent on a dry weight basis, or commodities or products manufactured from industrial hemp.

*Marijuana-Infused Products*: products that are infused with marijuana or an extract thereof and are intended for use or consumption other than by smoking, including, but not limited to, edible products, ointments, tinctures, and concentrates.

*Medical* Marijuana Cultivation Facility: a facility licensed by the State of Missouri to acquire, cultivate, process, store, transport, and sell marijuana to a Medical Dispensary Facility, Medical Marijuana Testing Facility, or to a Medical Marijuana-Infused Products Manufacturing Facility.

Medical Marijuana Dispensary Facility: <u>A facility licensed by the State of Missouri where Marijuana</u> and/or Marijuana-Infused Products are dispensed for Medical or adult use. Dispensary Facilities may receive transaction orders at the Dispensary directly from the consumer in person, by phone, or via the internet, including from a third party as set forth in Article XIV of the Missouri State Constitution.

a facility licensed by the State of Missouri to acquire, store, sell, transport, and deliver marijuana, marijuana-infused products and drug paraphernalia used to administer marijuana as provided for in this section to a qualifying patient, a primary caregiver, another Medical Marijuana Dispensary Facility, a Medical Marijuana Testing Facility, or a Medical Marijuana Infused Projects Manufacturing Facility.

*Medical* Marijuana-Infused Products Facility: a facility licensed by the State of Missouri, to acquire, store, manufacture, transport, and sell marijuana-infused products to a Medical Marijuana Dispensary Facility, a Medical Marijuana Test Facility, or to another Medical Marijuana-Infused Projects Facility.

*Medical Marijuana*: <u>Marijuana that is available only to a qualified patient under the Missouri State</u> <u>Constitution to receive Medical Marijuana.</u>

marijuana that is available only by prescription and used to treat a variety of medical conditions.

<u>Medical Marijuana Patient: a person qualifying under the Missouri State Constitution to receive Medical</u> <u>Marijuana.</u>

*Medical Marijuana Testing Facility*: a facility certified by the State of Missouri, to acquire, test, certify, and transport marijuana.

*Medical Marijuana Use* means any facility or premises which is used for a Medical Marijuana Dispensary, Infused Products Facility, or Cultivation Facility.

<u>Medical Marijuana Use</u> means any facility or premises which is used for a Dispensary, Infused Products Facility, or Cultivation Facility which only provides services or produces products intended only for Medical Marijuana Patients or the primary caregiver of a Medical Marijuana Patient.

"Then existing" means any school, child day-care center, or church with a written building permit from the city to be constructed, or under construction, or completed and in use at the time the prospective state applicant for a Medical Marijuana Use first notifies the City of Rolla of the applicant's contingent legal right to operate at the proposed location by putting the subject property under contract.

General. The following generally applies to Medical Marijuana Uses:

- a. <u>In determining compliance with the measured separation, the distance shall be determined by</u> <u>the nearest building corner of the Medical Marijuana Use applicant to the nearest building</u> <u>corner of any school, church or regular place of worship as measured in a straight line.</u>
- b. In determining compliance with the measured separation, the distance shall be determined by the nearest building corner of the Marijuana Use applicant to the nearest building corner of any school, church or regular place of worship as measured by the shortest path between the demarcation points that can be lawfully traveled by foot; or pursuant to guidance provided by the Missouri Department of Health and Senior Services.
- c. <u>Onsite Usage Prohibited</u>. No marijuana may be smoked, ingested, or otherwise consumed on the premises of any <u>Medical</u> Marijuana Use facility during regular business hours.
- d. <u>Display of Licenses Required</u>. The <u>Medical</u> Marijuana Use license issued by the State of Missouri shall be displayed in a prominent place in plain view near the front entrance of the facility.

Medical Marijuana Dispensaries. No Building shall be constructed, altered or used for a Medical Marijuana Dispensary without complying with the following regulations in this section subchapter:

- No Medical Marijuana Dispensary shall be located within 500' (five hundred feet) of a then existing elementary or secondary school, child daycare center, or church. Measurement shall be in a method consistent with the city's existing liquor license measurement standard.
- 2) \* "Then existing" shall mean any school, child day-care center, or church with a written building permit from the city to be constructed, or under construction, or completed and in use at the time the prospective state applicant for a Medical Marijuana Dispensary first notifies the City of Rolla of the applicant's contingent legal right to operate at the proposed location by putting the subject property under contract.
- 3) Onsite Usage Prohibited. No marijuana may be smoked, ingested, or otherwise consumed on the premises of a Medical Marijuana Dispensary building.
- 4) Hours of Operation. All sales or distribution of Medical Marijuana and any other products sold to the public through a Medical Marijuana Dispensary shall take place between the hours of 8:00 a.m. and 8:00 p.m., Monday – Sunday. Medical Marijuana Dispensaries shall be secured and closed to the public after the hours listed in this subsection and no persons not employed by the Medical Marijuana Dispensary may be present in such a facility at any time it is closed to the public.
- 5) Display of License Required. The Medical Marijuana Dispensary license issued by the State of Missouri shall be prominently displayed in a highly visible location, easily seen by patients on the dispensary's sales floor.
- 6) Site Plan Review. Any plans for a Medical Marijuana Dispensary shall meet the standard new construction requirements.

7) Spacing. No Medical Marijuana Dispensary shall be operated or maintained within 500' (fivehundred feet) of another Medical Marijuana Dispensary except when marijuana sales represent less than 5% of the dollar volume of sales a state or federally licensed pharmacy.

<u>Medical</u> Marijuana-Infused Products Facility. No building shall be constructed, altered or used for a Medical Marijuana-Infused Products Facility without complying with the following regulations:

- 1. Distance Requirement. No Medical Marijuana-Infused Products Facility using any shall be located within 500' (five-hundred feet) of a then existing elementary or secondary school, licensed child day care center, or church.
- 2. Outdoor Operations or Storage. All operations and all storage of materials, products, or equipment shall be within a fully secured area inside the building structure or outdoors on the property in an area enclosed by a razor wire fence at least ten (10) feet in height, not including the razor wire.
- 3. Onsite Usage Prohibited. No marijuana may be smoked, ingested, or otherwise consumed on the premises of any Medical Marijuana-Infused Products Facility during regular business hours.
- 4. Hours of Operation. All Medical Marijuana-Infused Products Facilities shall be closed to the public, between the hours of 10:00 p.m. and 8:00 a.m. No persons not employed by the business shall be on the premises at any time without being approved entry and logged in by building security personnel and are required to obtain a visitor pass.
- 5. Display of License Required. The Medical Marijuana-Infused Products Facility license issued by the State of Missouri shall be displayed in a prominent place in plain view near the front desk of the facility.
- 6. Site Plan Review Required. Any plans for a Medical Marijuana-Infused Products Facility shall meet standard new construction requirements.

<u>Medical Marijuana Cultivation Facility.</u> No building shall be constructed, altered or used for a <u>Medical</u> Marijuana Cultivation Facility without complying with the following regulations:

- Distance requirement. No Medical Marijuana Cultivation Facility shall be located within 1,000' (one thousand feet) of a then existing elementary or secondary school, state-licensed child daycare center or church.
- 2. Outdoor Operations or Storage. All operations and all storage of materials, products, or equipment shall be within a fully secured area inside the building structure or outdoors on the property in an area enclosed by a razor wire fence at least 10 feet in height, not including the razor wire.
- 3. Onsite Usage Prohibited. No marijuana may be smoked, ingested, or otherwise consumed on the premises of any Medical Marijuana Cultivation Facility during regular business hours.
- 4. Hours of Operation. All Medical Marijuana Cultivation Facilities shall be closed to the public, between the hours of 10:00 p.m. and 8:00 a.m. No persons not employed by the business shall be on the premises at any time without being approved entry and logged in by building security personnel and are required to obtain a visitor pass.
- 5. Display of Licenses Required. The Medical Marijuana Cultivation Facility license issued by the State of Missouri shall be displayed in a prominent place in plain view near the front entrance of the facility.
- 6. Site Plan Review Required. Any plans for an indoor "Medical Marijuana Cultivation Facility" shall meet the standard new construction requirements of the "Heavy Manufacturing District" outlined in this Title. Any outdoor "Medical Marijuana Cultivation Facility" shall meet the standard requirements for any other crop, except as otherwise set forth herein. No outdoor "Medical Marijuana Cultivation Facility" shall be permitted within 1,000' (one thousand feet) of

a then existing elementary or secondary school, state-licensed child daycare center or church\* or within 1,000' (one thousand feet) from any residentially zoned property.

#### **DIVISION 9. "C-2" GENERAL RETAIL DISTRICT**

Sec. 42-189.1. Uses Permitted.

(18) Medical Marijuana Dispensary Facility.

## Sec. 42-189.2. Conditional uses that may be permitted by the Planning and Zoning Commission and the City Council in accordance with Section 42-234.

(8) Medical Marijuana Testing Facility.

#### DIVISION 10. "C-3" HIGHWAY COMMERCIAL DISTRICT

#### Sec. 42-192.2. Conditional Uses.

In accordance with Division 16 of this Article and with the issuance of a Conditional Use Permit, the following uses are permitted in the C-3 zoning district.

(10) Medical Marijuana-Infused Products Facility

#### **DIVISION 11. "CC" CENTER CITY DISTRICT**

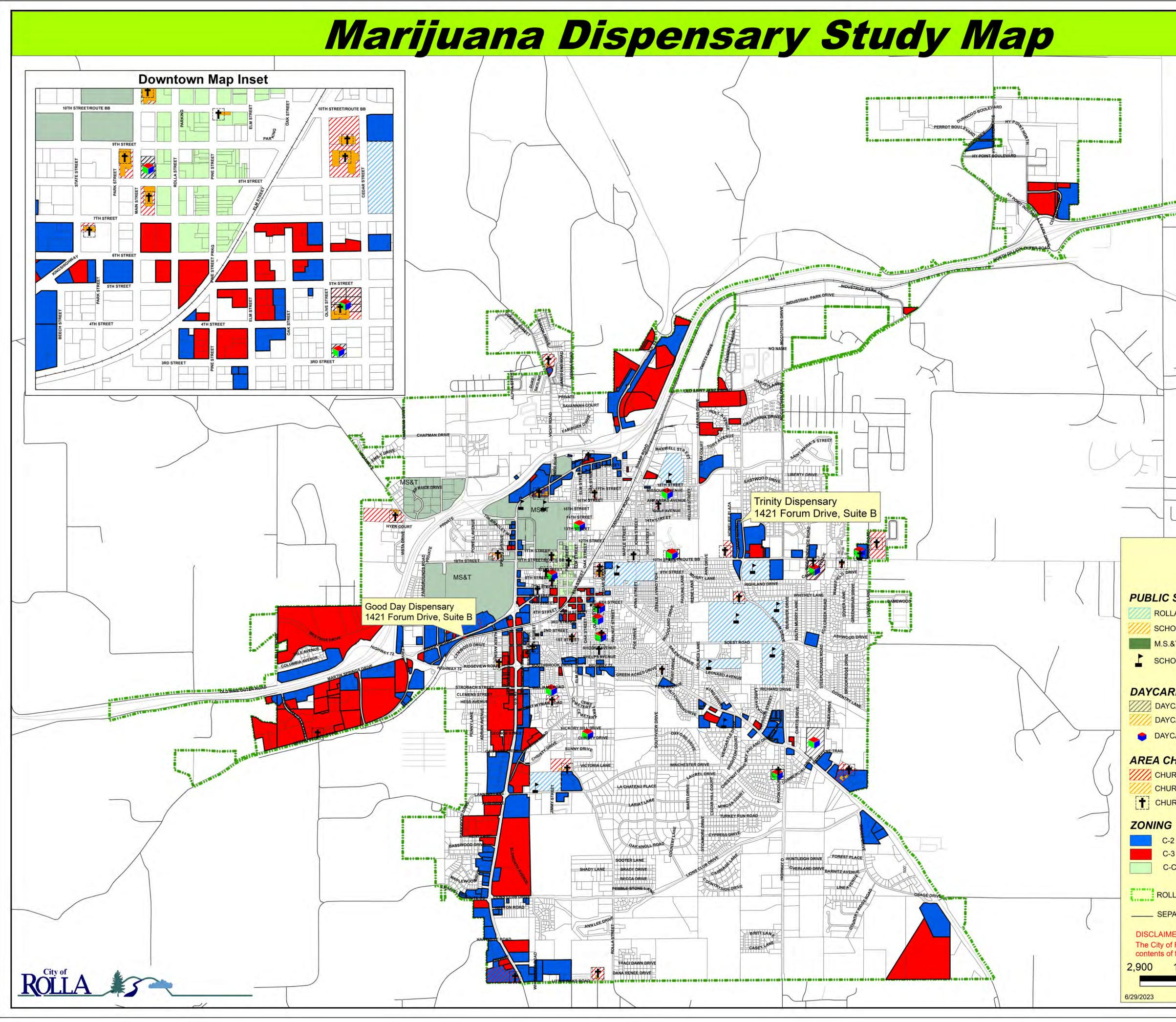
#### Sec. 42-194.1. Uses Permitted.

(4) Medical Marijuana Dispensary Facility.

#### DIVISION 12. "M-1" LIGHT MANUFACTURING DISTRICT

#### Sec. 42-196.1 Uses Permitted.

(54) Medical Marijuana Cultivation Facility; Medical Marijuana-Infused Products Facility.



# DILLION OUTER ROAD THE LEAST NO. Legend **PUBLIC SCHOOLS** ROLLA PUBLIC SCHOOL PROPERTY SCHOOL BUILDING M.S.&T. PROPERTY SCHOOL DAYCARE FACILITIES DAYCARE CENTER PROPERTY DAYCARE BUILDING DAYCARE FACILITY AREA CHURCH'S CHURCH PROPERTY CHURCH BUILDING + CHURCH C-2 GENERAL RETAIL DISTRICT C-3 HIGHWAY COMMERCIAL DISTRICT C-C CENTER CITY DISTRICT ROLLA CITY LIMITS \_\_\_\_\_ SEPARATION DISTANCE DISCLAIMER: The City of Rolla does not guarantee complete accuracy of the contents of this map. All data should be considered approximate. 2,900 1,450 2,900 0 Feet